



United Nations • Educational, Scientific and • Cultural Organization •

Rock Islands

Rock Islands Southern Lagoon inscribed on the World Heritage List in 2012

# **Rock Islands Southern Lagoon**

# **Management Plan**

# 2012-2016



**Koror State Government** 

**Republic of Palau** 



### Permission to utilize information

Permission to use or copy any content from this document must be granted by Koror State Government. Please contact Koror State Department of Conservation and Law Enforcement.

JS.

2

(C

Phone: 680-488-4001

Email: koror.rangers@gmail.com



Koror State Government P.O. Box 116 Koror, Republic of Palau All rights reserved © 2012



## Foreword

The Rock Islands Southern Lagoon is an extremely important area for Palau, supporting biodiversity, fisheries, tourism and cultural values. The area has been recognized as having outstanding universal value, through its inscription as a United Nations Educational, Scientific, and Cultural Organization (UNESCO) World Heritage site. It is the intent of this Management Plan to maintain these abundant and diverse natural, cultural and historical resources, so they can continue to be used and enjoyed by the community, and so that these values remain strong into the future. The area is an internationally renowned tourist destination, and as such underpins the nation's economy. It is important that the people of Palau benefit from the revenue generated from such use of the area, and that all management is designed with the community in mind.

The Koror State Department of Conservation and Law Enforcement (KSDCLE) is solely responsible for the coordinated management of the Rock Islands Southern Lagoon (RISL), including enforcement and surveillance. Increasing resource uses and pressures within the area has led to the recognition of the need to implement more strategic and integrated management. In 2004, the first Management Plan for the RISL was created, designed to be used as a comprehensive framework for managing the area's resources.

This current Management Plan, effective between 2012 and 2016, is a revision of that original plan, and is intended to be used as a working document to guide all management activities within the RISL for the next five years. Lessons learned from the previous management plan were used to focus on the key priorities for the area, and to ensure that all management activities are Specific, Measureable, Achievable, Relevant and Time-bound (SMART) objectives that can be realistically implemented in a timely manner. This plan recognizes that long-term management must be strategic, and that key activities must be undertaken first. For instance, there is a need to build baseline scientific knowledge about the area in order to inform future management. The plan also focuses many actions on enhancing regulations and zones to guide management, which is a key foundation for all future management actions. The recent inscription as a UNESCO World Heritage Site requires more rigorous management of the area, and places management efforts under international scrutiny.

The plan was developed with assistance from the Palau Conservation Society, The Nature Conservancy, and an appointed Executive Committee. The planning team also engaged in numerous consultations with key stakeholders and agencies involved in implementing management activities, to ensure input and support. KSDCLE will continue to work closely with the community and key partners to ensure community involvement and commitment, and the effective implementation of this Management Plan.

3

Sincerely,

Dear

Yositaka Adachi Governor, Koror State Government



This plan has been reviewed and approved by the Rock Islands Management Plan Executive Committee and the Governor of Koror State, Yositaka Adachi.

July 30, 2012

Governor Yositaka Adachi

Speaker Eyos Rudimch Committee Chair, 9th Koror State Legislature

Tutoud Ngiralmau Committee Vice Chair, Koror State Planning Commission

Vice-Speaker Franco Gibbons Chairman Environmental Committee, 9th Koror State Legislature

Jason Nolan Chairman Tourism Committee, 9th Koror State Legislature

**Ernest Ongidobel** *Rechucher ra Ioulidid*, House of Traditional Leaders

Ermas Ngiraelbaed Chairman, Koror State Public Lands Authority

Isaias Oiterong Director, Department of Public Works

**Gail Rengiil** Director, Department of Treasury

**Deborah Toribiong** Office Manager, Department of State and Cultural Affairs

Elia Yobech Ngarametal Association, Traditional Men's Group

Laurinda Waisang F. Mariur Ipang Seineng Traditional Women's Group

Sunny O. Ngirmang Ngara Maiberel Traditional Women's Group

Jose Ise Director, Department of Conservation and Law Enforcement

## **Table of Contents**

 $\bigcirc$ 

A B = C A R O

Foreword	3
Approval Page	4
List of Acronyms	6
Chapter 1: Introduction	7
Background to the Management Plan	7
Purpose of the Management Plan	8
Geographic Scope of the Management Plan	8
Implementation of the Management Plan	9
Key Management Issues for the Rock Islands Southern Lagoon	9
Chapter 2: Management Vision, Goals and Objectives and Actions	11
Management Vision	11
Overarching Management Goal	11
Key Management Goals	11
Key Management Objectives	12
Management Actions	14
Goal 1: Biodiversity/Natural System Health Enhancement	14
Goal 2: Subsistence and Commercial Fisheries Improvement	
Goal 3: Cultural and Historical Preservation.	
Goal 4: Tourism, Recreation, and Economic Enhancement	
Goal 5: Koror State Government Institutional Capacity Development	
Chapter 3: Implementation of the Management Plan	31
Current Administration and Coordination of the Management Area	
Partner Organizations/ Departments	
Implementation Strategies	
Timeline of Implementation	54
Finance and Budget	
Chapter 4: Monitoring and Evaluation	65
Monitoring and Evaluation of the Effective Implementation of the Management Plan	65
Review of the Management Plan	67
Monitoring and Evaluation of Resources	67
Chapter 5: Zoning and Legislative Background	68
Rock Islands Southern Lagoon Area Zoning	68
Rock Islands Southern Lagoon Legislation	69
Chapter 6: Background Information/ Description of the Management Area	72
Geology	72
Biodiversity	73
Cultural/Historical Values	77
Fisheries Values	79
Tourism/Recreational and Economic Values	80
Acknowledgements	81
References	82

X N XOT

W C

Y

フリー

JE IL

se

× C

派文

`₹•≦₩-\$

(0

## List of Acronyms

 $\bigcirc$ 

AG	Attorney General
BAC	Bureau of Arts and Culture
BMR	Bureau of Marine Resources
BMPs	Best Management Practices
BNM	Belau National Museum
BPS	Bureau of Public Safety
BTA	Belau Tourism Association
BOA	Bureau of Agriculture
COC	Chamber of Commerce
CIP	Capital Improvement Project
CRRF	Coral Reef Research Foundation
CPUE	Catch Per Unit Effort
DEH	Division of Environmental Health
DFW	Division of Fish and Wildlife
DOI	Division of Immigration
DMLE	Division of Marine Law Enforcement
EIA	Environmental Impact Assessment
EQPB	Environmental Quality Protection Board
FIA	Fisheries Impact Assessment
GIZ	Deutsche Gesellschaft für Technische Zusammenarbeit
KPC	Koror Planning Commission
KSDSCA	Koror State Department of State and Cultural Affairs
KSDCLE	Koror State Department of Conservation and Law Enforcement
KSDPW	Koror State Department of Public Works
KSDT	Koror State Department of Treasury
KSL	Koror State Legislature
KSPLA	Koror State Public Lands Authority
MNRET	Ministry of Natural Resources, Environment and Tourism
MOA	Memorandum of Agreement
MOE	Ministry of Education
MOJ	Ministry of Justice
MOS	Ministry of State
MOH	Ministry of Health
MPA	Marine Protected Area
OERC	Office of Environmental Response Coordination
PALARIS	Palau Automated Land and Resources Information System
PAN	Protected Areas Network
PCC-CRE	Palau Community College - Cooperative Research and Extension
PCA	Palau Clam Association
PCS	Palau Conservation Society
PSFA	Palau Sports Fishing Association
PICRC	Palau International Coral Reef Center
PVA	Palau Visitors Authority
RISL	Rock Islands Southern Lagoon
SOPAC	Scripps Orbit and Permanent Array Center
SPC	Secretariat of the Pacific Community
TNC	The Nature Conservancy
UNESCO	United Nations Educational, Scientific, and Cultural Organization

20

NS L

15

T-

(0

6

se

JS.

T

シノ士




## **Chapter 1: Introduction**

## **Background to the Management Plan**

The Rock Islands Southern Lagoon (RISL) of Koror State is an area of extreme importance to Palau for its biological, cultural, historical and economic values. The area's exceptional value was recognized when it was inscribed on June 29, 2012, as a mixed UNESCO World Heritage Site, for both natural and cultural criteria. The RISL is the first area in Palau to be awarded this prestigious recognition, and only one of four sites in the Pacific that are inscribed as a mixed site.

The RISL is internationally known for its stunning beauty, both above and below the water. As a worldclass dive destination, the area provides the foundation for Palau's tourism industry and in turn, the nation's economy. Commercial and subsistence fisheries in the area also contribute substantially to the nation's financial health, as well as providing a stable subsistence for the community.

However, the value of the RISL to Palau goes far beyond economics. The area is an integral part of Palau's cultural heritage, with prehistoric rock paintings, archaeological remains and a rich oral history. The area continues to be culturally important for its current use by locals visiting the area for recreation, fishing and gleaning. The RISL also contributes significantly to Palau's biodiversity and provides important habitat for the country's endemic and endangered species.



The proper management and maintenance of the area is therefore critical for the wellbeing of Palau's economy, culture and biodiversity. The Koror State Government has jurisdiction over the RISL Management Area. In the past, the Traditional Leaders have always taken responsibility for the RISL, governing with customary law and traditional management. However, the increasingly intensive and varied use of the area has created greater and more complex challenges for management, resulting in Koror State taking an increasingly active role to improve management of the area. Since the 1960's, Koror State Government has passed numerous laws governing the RISL. In 1956, the *Ngerukewid* Islands Wildlife Preserve, within the RISL, was established, making it the first formally protected area in Palau. In 1999 the entire RISL was designated as a managed conservation zone. In 2004, the Sixth Koror State Legislature passed a resolution to create the first integrated management plan for the conservation of the RISL's resources. An Executive Committee was appointed by the governor to oversee the development of the five year Management Plan, effective between 2004 and 2008.

This current five year plan is a revision of that management plan, and was developed by the Koror State Department of Conservation and Law enforcement (KSDCLE), in conjunction with an appointed Executive Committee. Integral support and assistance for this review process was provided by Palau Conservation Society and The Nature Conservancy. Effective between 2012 and 2016, this plan aims to use the lessons learned from the previous plan to create a more feasible and achievable management framework. One of the key problems identified throughout the implementation of the previous management plan was the need for key baseline data essential for informing management decisions. This Management Plan therefore aims to work on collecting that data to better understand the current biological health of the RISL, and the key

**₹**∎≦₩\_&

resource uses and pressures. The planning team also identified the need to include a component focusing on cultural values, to include specific management actions that were not indicated in the previous plan. There is also a focus on internal institutional capacity building of Koror State Government to ensure that the increased management efforts required can be effectively met.

## **Purpose of the Management Plan**

The purpose of this Management Plan is to establish a comprehensive, coordinated management program for the RISL for the next five years. The Management Plan covers all management activities within the RISL. The plan is designed to ensure that the natural, economic, cultural and historical values of the RISL are effectively managed and balanced, for the continued sustainable use and enjoyment of the community. This plan, which is the second management plan for the RISL, is an important part of an on-going cycle of design, implementation and review, and should be viewed as a "working plan" rather than a static document. The plan is intended to provide a framework for collective decision-making by Koror State and stakeholders over the coming years. Acting within this framework and upon a continually growing base of shared knowledge and skills, Koror State Government can continue to improve and refine their management responses over time.

## **Geographic Scope of the Management Plan**

The RISL covers all of Koror State's waters, from its boundaries with Airai and Aimeliik States in the north, to *Bailechesengel* Point in the southwest and the boundary of Peleliu State in the south, and

includes all waters from the traditional baselines to 12 nautical miles seaward, as described in the State Constitution (see Figure 1). The RISL Management Area covers  $km^2$ . approximately 1000 and includes all land areas within these waters except for the northern Koror Islands that form the main Koror area. The islands town of Ngerkebesang, Ngerur and Ngemelachel, and any other small islets or islands joined by causeway or bridge are also considered to be

part of the town area and are outside the RISL.

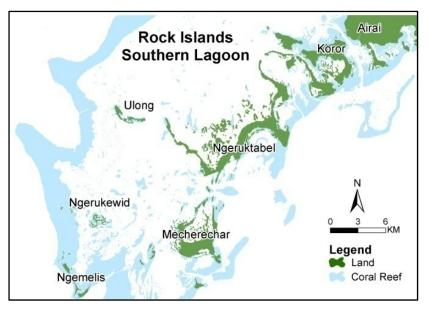


Figure 1. Map of the Rock Islands Southern Lagoon Management Area (all Koror State waters and land, excluding the main Koror town area and other urban areas).

8



## **Implementation of the Management Plan**

The Koror State Department of Conservation and Law Enforcement is responsible for the implementation of the Management Plan. Other Koror State departments, such as State and Cultural Affairs, and Public Works, will also be largely involved in the implementation of management activities. Koror State will work closely with the Traditional Leaders of Koror, the community, key stakeholders, National Government agencies, and national and international resource agencies to implement the plan. Specific actions will be implemented by the appropriate partnering organizations and agencies (see Chapter 3). The plan will be implemented immediately and be in effect for the next five years. It will be reviewed after two years to assess the effective implementation of the Management Plan.

## Key Management Issues for the Rock Islands Southern Lagoon

Although the RISL is currently in good health, there are increasing pressures on resources as Palau develops. The planning process identified four major management priorities for the area: biodiversity and natural systems; fisheries; cultural and historical values; and tourism, recreation and economic values. The key management issues for the RISL are focused on maintaining and enhancing the health of these different aspects, and addressing current and future threats.

Conservation targets identified through the Conservation Action Planning (CAP) process for the RISL include: coral reefs; seagrass ecosystems; beach strand ecosystems; forest ecosystems; mangrove ecosystems; iconic species; invertebrates; birds; jellyfish (specific to Jellyfish Lake); and cultural and historical sites.

The main issues and threats affecting the natural biodiversity of the RISL include over-exploitation of resources, climate change, and invasive species. These issues have potential to negatively impact and considerably undermine the health of both ecosystems and species, including important endemic and endangered species. Specific threats for natural systems targets identified during the CAP process included: dredging; overharvesting; dynamite fishing; pollution (solid waste and waste water); coral bleaching; sea level rise; ship/boat grounding; divers' impacts (coral trampling); hunting; and infrastructure development.

For fisheries, over-exploitation of resources has been and will continue to be a serious issue in the RISL, which is believed to have significantly reduced certain fish stocks. These important fish species will also be greatly impacted by any threats to natural ecosystems. Managers must work with fishermen to ensure that sustainable harvesting is practiced.



It is important to recognize the cultural values of the area and issues affecting these values, which need more management attention. The many cultural sites in the RISL, including stone-work villages and rock-art, are in need of rehabilitation and maintenance work to protect and preserve them against threats, including environmental weathering. The work has been ongoing, but is considerable, and as such poses a significant management issue to make sure that all of these cultural sites have been addressed. Historical sites, such as WWII relics, also need to be assessed and managed. These historical relics include unexploded ordnance that are still present within the RISL, including at wrecks used as dive sites, which poses safety issues. The CAP process identified the following threats to cultural and historical sites: pollution; lack of maintenance; lack of awareness of their presence and value within the RISL; looting or damage by treasure hunters; loss of cultural value or importance (language, values, norms); and lack of clear roles and responsibility regarding jurisdictional responsibility.

▓≥€₹₹₿₢



10

To ensure long-term economic health for Koror State and Palau it is essential to effectively manage tourism in the RISL, as it is the backbone of the nation's economy. As such, it is extremely important that tourism in the area is promoted internationally and is at a world class standard for visitors. New ventures, including cultural tours, need to be developed to strengthen the tourism industry. At the same time, it is also essential that tourism does not negatively impact the area. For instance, the high visitation at *Ongeim'l Tketau* (Jellyfish Lake) is of concern. Tourism therefore needs to be rigorously regulated and managed, and Koror State Government needs to work closely with the tourism industry to ensure compliance. Community access and recreational use of the RISL is also a priority, and it is important to make sure that tourism use of the area does not detract from the enjoyment of locals. Other potential uses of the area include boating, as a part of tourism and for other recreational uses. The increasing boating and water activities in the RISL have both safety and environmental implications, and must be managed accordingly.

In conjunction with tourism use of the area is the issue of development. Development was identified during the CAP process as one of the major threats to conservation targets. As a zoned conservation area, development must be kept to a minimum within the area, while still allowing for essential tourist and local recreational facilities. Impacts of development from surrounding urban areas must also be managed, to ensure that ecosystems are not polluted and degraded.

All of the four major management aspects are necessarily linked and interactive, and therefore management needs to be integrative. Fisheries and tourism depend upon healthy natural resources. In turn, the health of natural ecosystems is greatly impacted by the exploitation of resources, and thus fisheries and tourism must be sustainably managed. However, the use of the RISL by different stakeholders may be varied and conflicting. Koror State Government must therefore work to make sure that all values are balanced. This is one of the key management difficulties.



## **Chapter 2: Management Vision, Goals, Objectives and Actions**

## **Management Vision**

To maintain the spectacular beauty and the abundant and diverse natural, cultural and historical resources of the Rock Islands Southern Lagoon, so that it can continue to be used and enjoyed by current and future generations of the people of Koror and Palau and remain a central part of our culture and lifestyle, and for the current and future enjoyment of the world.

## **Overarching Management Goal**

To provide for the sustainable use and conservation of the natural, cultural and historical resources of the Rock Islands Southern Lagoon.

## **Key Management Goals**

#### Goal 1: Biodiversity/ Natural System Health Enhancement

Maintain the full range and richness of biological diversity, species habitats, ecological processes and high environmental quality of the RISL.

#### **Goal 2: Subsistence and Commercial Fisheries Improvement**

Subsistence and commercial fishing and other extractive activities in the RISL are environmentally and economically sustainable and culturally compatible, and provide continued benefits to the people of Koror and Palau.

#### **Goal 3: Cultural and Historical Preservation**

Nurture and sustain Palauan culture by preserving and maintaining the landscapes, archaeological features and oral traditions associated with the stonework village sites in the RISL, and preserve Koror's historical sites.

#### Goal 4: Tourism, Recreation, and Economic Enhancement

High quality tourism and recreational activities in the RISL are environmentally and economically sustainable, culturally compatible and provide benefits to the people of Koror and Palau.

#### **Goal 5: Koror State Government Institutional Capacity Development**

Improve the institutional capacity of Koror State Government to effectively manage the RISL, focusing on strengthening regulatory frameworks, enforcement and surveillance, and building relationships and communication with key organizations and stakeholders relevant to the implementation of activities.



## **Key Management Objectives**

#### Goal 1: Biodiversity/Natural System Health Enhancement

- > Maintain or increase the health of essential fish habitats and fish species.
  - ♦ By 2015 surveys of valuable food fish in the RISL are conducted.
  - By 2016 management in the RISL is informed by data, such as the findings and recommendations of the fish surveys and monitoring of existing Marine Protected Areas (MPAs).
- By 2016 biological baseline data within the RISL has been developed, focusing on key terrestrial and marine species.
- By 2015 the effectiveness of protected areas in the RISL has been strengthened, by creating new Conservation Areas, and promoting the importance of protected areas to the community.
- By 2016 strategies have been developed to enhance the resilience of ecosystems in the RISL to climate change.
- By 2016 strategies and plans have been developed and implemented to prevent the establishment of new marine or terrestrial invasive species, and reduce the distribution and area covered by existing invasive species in the RISL.

#### **Goal 2: Subsistence and Commercial Fisheries Improvement**

- > Ensure fisheries are sustainable by decreasing overall fishing pressure in the RISL.
  - By 2016 Koror State Government has developed the institutional capacity to manage and regulate fisheries.
  - By 2016 subsistence and commercial fishing and other extractive activities in the RISL are guided by zones and associated regulations.
- By 2016 best management practices for key species are developed, including sustainable harvest rates and reseeding programs.
- By 2016 aquaculture within the RISL is in accordance with Koror State Government aquaculture zones and regulations.

#### **Goal 3: Cultural and Historical Preservation**

- Strengthen and enhance Koror State's traditional and cultural connection to the RISL's stone work villages, and preserve historic sites within the RISL.
- By 2014 Koror State Government has developed a program for protecting and rehabilitating cultural sites and features in the RISL, including the creation of a State registry, and the development of protocols and plans.
- By 2016 at least three village sites that are in critical need of care or rehabilitation have been identified and a plan for their rehabilitation developed.
- By 2015 50% of the traditional *cheldebechel* of Koror have access to information on and value the importance of the RISL to Koror's cultural heritage.
- By 2014 Koror State Government has developed a program for protecting and preserving historical relics/ sites in the RISL (i.e. WWII relics), including the creation of a State registry, and the development of protocols and plans.
- By 2016, a permanent exhibit depicting RISL and Koror State cultural traditions and historic era is established at the Belau National Museum.

12

W A

#### Goal 4: Tourism, Recreation, and Economic Enhancement

- Enhance tourism guidelines and regulations and ensure that tour operators and tour guides are in compliance with these.
  - By 2015 all tour operators are familiar with and are implementing tours according to the tour guide certification program.
  - By 2016 tour operation guidelines and plans to ensure sustainable and low impact tourism have been developed.
- Strengthen and enhance the cultural aspect of Koror State's RISL visitor experience.
  - By 2015 the cultural heritage of at least three tourism sites have been identified and developed as part of the RISL visitor experience.
  - By 2015 cultural heritage training for tour guides has been developed and incorporated into tour guide training.
  - ✤ By 2016 at least 25% of tour operators in the RISL have integrated traditional cultural resource tours into their tour programs.
- > Promote the historical aspect of Koror State's RISL visitor experience.
  - By 2015, guidelines and training for tour operators have been developed concerning historical sites, and incorporated into tour guide training.
- > Strengthen and enhance the natural aspect of the RISL visitor experience.
  - By 2016 new nature-based tourism ventures are under development, particularly regarding the opportunity to build a bird-watching tourist market.
- Maintain local resident access to the RISL and enhance the local Palauan visitor experience/ recreational use.
  - ♦ By 2016 facilities at key local only sites have been constructed and/or improved.
  - ♦ By 2016 develop best management practices (BMPs) for local site use.
- By 2016, develop and enhance regulations and monitoring to ensure that development in the RISL is strictly controlled, while allowing necessary infrastructure to support better management of the area.
- By 2016 develop/enhance regulations and monitoring for development in and around Koror to minimize degradation and pollution impacts in the RISL.
- By 2016 regulations and guidelines have been developed to ensure boating safety and minimize the impact of boating activities in RISL waters, including the mooring/anchoring of vessels.

#### **Goal 5: Koror State Government Institutional Capacity Development**

- By 2016, regulatory and legislative frameworks for management in the RISL have been reviewed and, where appropriate, improved.
- By 2016 the capacity of Koror State Government to effectively carry out enforcement and surveillance activities in the RISL has been enhanced.
- By 2016, Koror State Government has worked to strengthen relationships and communication with organizations involved in the implementation of activities, and with key stakeholders/ resource users.
- By 2016 establish links with other management programs at a national, regional and international level to better manage the RISL.



## **Management Actions**

### Goal 1: Biodiversity/ Natural System Health Enhancement

#### **Description of Management Issue**

The RISL contains diverse marine and terrestrial ecosystems, including coral reefs, lagoons, marine lakes, the pelagic ocean, seagrass beds, mangroves, limestone forest and strand forest (see Chapter 5). These ecosystems are important habitat for species, and are natural laboratories for scientific research and education. The RISL is critically important for several Palauan endemic and endangered species, including marine lake jellyfish, green turtles, hawksbill turtles, dugongs, and the Micronesian megapode. The marine ecosystems also support economically important food fish. The unique and diverse natural values of the RISL were recognized with its inscription as a UNESCO World Heritage site.

Marine and terrestrial ecosystems are generally considered to be in good condition, but are vulnerable to over-exploitation of resources, climate change, disturbance, and invasive plants and animals.



It is believed that fishing pressure in the RISL has reduced the abundance and health of certain fish populations. Not only is the long-term viability of these species a management concern, but the reduction of key fish species can negatively impact the whole ecosystem. For instance, lowered numbers of herbivorous fish can result in an increase in algae on coral reefs, affecting their health and recruitment. Management actions include conducting surveys of fish populations and habitats, and using this data to inform strategies to aid recovery of observed problems, and protect critical areas.





Climate change is likely to have a significant impact on the RISL's natural resources, particularly the coral reefs. The devastating effects of elevated sea temperatures were seen in the RISL in 1998, when the El Nino La Nina- Southern Oscillation (ENSO) event caused significant coral bleaching throughout Palau. The



projected increase in sea temperatures is expected to be a major issue for the area, triggering frequent and severe bleaching events. Increasing sea levels and the associated impacts of shoreline erosion is another issue that needs to be addressed. Management actions regarding these issues focus on building knowledge and strategies to enhance the resilience of ecosystems in the RISL to climate change threats, including continuing research into key climatic stresses, and developing action plans to reduce nonclimatic stresses which weaken ecosystem resilience.

Introduced and invasive species pose an imminent threat to the biological and economic value of the RISL's resources. Although relatively few species have become established in the area, invasive species have the potential to alter the natural structure and balance of the marine and terrestrial ecosystems if they are not carefully controlled. Management actions are aimed at preventing the establishment of new invasive species, and reducing the distribution and area covered by existing invasive species in the RISL.





The long-term goal for the RISL is to effectively increase the health of key species and ecosystems, and ensure that the use of natural resources in the RISL has minimal impact. However, there is little baseline biological data on the RISL, which is crucial for effective management and the identification of key areas for protection. Therefore, the current Management Plan focuses on increasing biological knowledge through scientific surveys, including surveys of birds, turtles, dugong, ants, plants and the marine lakes. This will then inform further management actions in future management plans.

#### **Management Actions**

726

# Table 1. Biodiversity/Natural System Health Enhancement Management Actions Biodiversity/Natural System Health Enhancement Management Actions

フリー

MI

Biodiversity/Natural System F	Iealth Enhancement Management Actions
Objectives	Actions
By 2015 surveys of valuable food fish in the RISL are conducted.	<ul> <li>Conduct survey of valuable food fish species, including fish habitats.</li> <li>Focus on highlighting critical, high diversity and degraded habitats.</li> <li>Focus on fish spawning aggregations.</li> </ul>
	Work with Bureau of Marine Resources and fishermen's associations to identify traditionally known important habitats.
By 2016 management in the RISL is informed by data, such as the	Develop specific action plans for habitats showing degradation or poor health.
findings and recommendations of the fish surveys and monitoring of existing Marine Protected Areas	Develop specific action plans for identified critical habitat, including fish spawning aggregation sites.
(MPAs).	Continue monitoring of species health and abundance at Marine Protected Area monitoring sites to assess the effectiveness of protected areas.
By 2016 biological baseline data within the RISL has been developed, focusing on key terrestrial and	By 2015 create a database of all relevant scientific knowledge about the RISL to identify critical knowledge gaps and use existing data to inform policy.
marine species.	Conduct turtle nesting and population surveys.
	Conduct dugong habitat survey.
	Conduct survey of sea cucumber populations.
	Conduct bird diversity survey in the RISL. Emphasis on megapodes.
	<ul> <li>Conduct vegetation survey in the RISL.</li> <li>Focus on rare and/or endemic species.</li> </ul>
	Conduct ant diversity survey in the RISL.
	Continue monitoring and surveys of marine lakes, including monitoring of invasive species, pollution and weather.
By 2015 the effectiveness of protected areas in the RISL has been	Establish a "wildlife preserve" at <i>Kmekumer</i> Islands for the protection of Hawksbill nesting beaches, nesting turtles and eggs.
strengthened, by creating new Conservation Areas, and promoting the importance of protected areas to	Establish a protected area for known spawning site for <i>kemedukl</i> (humphead parrot fish).
the community.	Implement a public awareness campaign to promote the importance and benefits of protected areas for the community, to ensure greater compliance and effectiveness of these conservation areas.
By 2016 strategies have been	Continue and expand research on key stresses/ threats from climate change.
developed to enhance the resilience of ecosystems in the RISL to climate change.	Conduct research into the resilience of ecosystems to climatic stressors.
	Conduct research to assess current non-climatic stresses and threats to ecosystems, and conduct vulnerability assessments.
	Create action plans to reduce identified non-climatic stresses, to enhance ecosystem resilience.
	Identify best management practices (BMPs) for dealing with shoreline erosion in other similar ecosystems, and investigate the feasibility of implementing action plans based on these BMPs.
	Continue support of the long-term program to monitor shoreline erosion.

**文派 王同三** 源文


(C

712

-D

	3	>
	3	XXX
	2	$\lambda \lambda \lambda$
	5	XXX
AAA	Ø	$\lambda \lambda \lambda \rangle$
AAA	W	***
NN	2	$\lambda \lambda \lambda$
AND	5	***
AND	~	$\langle \mathcal{A}, \mathcal{A} \rangle$
A A		XXX
D.D.I	IE	$(\mathcal{A},\mathcal{A})$
AN	E	3
A	) *	22
AAA	1	$\lambda \lambda \lambda$
		$\lambda \lambda \lambda$
D.D.D	_	$\lambda \lambda \lambda$
D.D.I		$\lambda \lambda \lambda$
	K	333
	ĨĮ,	22
AN		$\lambda \lambda \lambda$
	×	$\lambda \lambda \lambda$
	C	22
111	Ð	KKKI
44		KKKA
44	-	$\langle \mathcal{A} \mathcal{A} \rangle$
in	J.S.	KKK,
222	B	AAA
1	7	XXX
44	3	AAA
44	Ż	K K K
444	*	AAA
444	C	AAA
11	$\supset$	AAA
in	â	AAA
in	¥	KKI
444	7	$\langle \mathcal{A} \mathcal{A} \rangle$
111	:02	$\langle \mathcal{A} \mathcal{A} \rangle$
44	$\leq$	AAA
444		KKK,
111	Ø	KKK
444	L	KKKI
444	-5	$\langle \langle \langle \langle \rangle \rangle \rangle$
11	6	$\langle \mathcal{A} \mathcal{A} \rangle$
1	2	<b>Ç</b> (

Biodiversity/Natural System Health Enhancement Management Actions			
Objectives	Actions		
By 2016 strategies and plans have been developed and implemented to prevent the establishment of new terrestrial or marine invasive species, and reduce the distribution and area covered by existing invasive species in the RISL.	Develop and begin implementation of a comprehensive and practical biosecurity (prevention and rapid response) plan for the RISL. Conduct survey of major invasive terrestrial species to assess priority problems. Assess and regularly monitor the distribution and area covered by invasive plant species on the Rock Islands. Develop opportunistic monitoring and response plan for identified marine invasives.		
	Develop and implement programs to manage/control priority invasive species in the RISL, including reporting systems and response strategies. Continue efforts to control the populations of Crown of Thorns Starfish within the RISL. Train the rangers and beach boys to identify and remove invasive terrestrial plant species, particularly from tourist areas and areas around picnic huts.		
	Continue rat control programs in the RISL to reduce rat populations. Remove invasive plant species from the RISL and regularly re-visit areas to monitor for and remove new growth. Develop outreach and education programs to increase awareness of all regulations relating to plants and animals in the RISL.		



OH

浙文

\*



Researchers and volunteers conducting turtle nest survey in the RISL. Photo by Chen, Po Hao.



17

SO

#### **Goal 2: Subsistence and Commercial Fisheries Improvement**

#### **Description of Management Issue**

The RISL is a major fishing area, for both commercial and subsistence fishing. As Koror is the main population center, the surrounding RISL waters are the most intensively used and important subsistence fishing areas for the people of Palau. Invertebrates are also heavily harvested by locals in the RISL, including crabs, lobsters, clams, shellfish, sea cucumbers and sea urchins. There is also major fishing pressure from commercial fisheries, including from foreign interests that are linked to local businesses. In many cases, there is overlap between subsistence and commercial fisheries, with many people selling some of their catch and keeping the rest.



This high level of fisheries is thought by many to have negatively impacted fish populations in the RISL. This is a major concern for the community, who rely on access to healthy fish stocks as a crucial everyday food source, and as a part of traditional practices. Commercial fishing is also economically valuable, and is an important source of income.



Fisheries must therefore be managed as a valuable resource for the people of Palau. The fishery management actions in this plan focus on achieving more sustainable fishing in the RISL, with priority to local communities, so that fisheries resources remain healthy for the future. Management actions are designed to reduce harvesting pressure and achieve an increase in the health of fish populations within the RISL, through creating a minimum amount of regulations and zones, and through investigating sustainable harvest rates for key species.

Aquaculture is also a fisheries management concern, with several aquaculture sites existing within the RISL. Aquaculture can act as an alternative to harvesting of wild populations, thus relieving pressure on

those fish stocks. However, aquaculture can also have adverse impacts on the marine environment, and add alternative pressures to natural systems and populations, particularly eutrophication (nutrient overload). Therefore, managers are concerned with limiting the number of aquaculture sites within the RISL, and ensuring they are firmly regulated. Management actions within this plan reflect those concerns, and include the creation of aquaculture zones, aquaculture regulations, and the continued, consistent monitoring of water quality at aquaculture sites.



#### **Management Actions**

# Table 2. Subsistence and Commercial Fisheries Improvement Management ActionsSubsistence and Commercial Fisheries Improvement Management Actions

N. Z.

1

Objectives	Actions				
<ul> <li>Ensure fisheries are sustainable by decreasing</li> </ul>	Develop/enhance regulations for subsistence, customary and commercial harvesting of fish and invertebrates in the appropriate zones.				
overall fishing pressure in the RISL.	<ul> <li>Develop harvesting restrictions for giant clams (e.g. through size and bag limits, moratorium on some species).</li> </ul>				
<ul> <li>By 2016 Koror State Government has developed the</li> </ul>	Develop State regulations for fishing gear and practices (e.g. net types) to address gaps in National regulations.				
institutional capacity to manage and regulate	Develop fishing regulations for tourists, with a permit for catch and release, and a separate permit allowing a limited catch to be kept.				
fisheries.	Develop a Fisheries Impact Assessment (FIA) procedure for Koror State.				
✤ By 2016 subsistence and	Create fisheries zones in the RISL.				
commercial fishing and	<ul> <li>Designate invertebrate no-harvesting zones in the RISL.</li> </ul>				
other extractive activities in the RISL are	Designate a tourists' fishing zone to limit the impacts by visitors.				
guided by zones and associated regulations.	Create clear no-take zones informed by the findings of the fish surveys and other information on critical/breeding habitat.				
	Create guidelines for fishing tournaments, including exemptions to the usual zones.				
	Strengthen the regulations on commercial fishing within the reef, including the ban on foreign-owned fishing businesses and joint-commercial fishing ventures with foreign fishermen.				
	Publicize harvesting regulations and conservation areas, including through the internet, brochures, posters, maps, newspaper, radio, television, and presentations and				
	signs on docks or other public places.				
	Develop and implement targeted awareness and education programs for resource users (including tourists) to increase their knowledge and understanding of the importance of fish resources and the reasons for regulations and restrictions, particularly focusing on the benefits of no-take zones to fisheries.				
By 2016 best management practices for key species are	Partner with relevant agencies to undertake research into sustainable harvest levels, focusing on:				
developed, including sustainable harvest rates and reseeding programs.	<ul> <li>Catch Per Unit Effort (CPUE) over time.</li> <li>Size and abundance of fish populations.</li> </ul>				
	Investigate the feasibility and/ or effectiveness of reseeding programs for key species such as rabbit-fish, trochus and/or grouper.				
	Create a reseeding program for giant clams.				
	Create guidelines for captive breeding programs supplying reseeding stock, to prevent negative genetic impacts.				
By 2016 aquaculture within the RISL is in accordance	Legislature passes law to adopt aquaculture zone/s in the RISL to contain aquaculture within existing areas.				
with Koror State	Assess the number and status of existing aquaculture sites.				
Government aquaculture zones and regulations.	Develop aquaculture regulations for Koror State.				
	By 2016 regulations have been developed which cap the number of aquaculture sites and enterprises within the RISL.				
	<ul> <li>Regulate the species which can be cultured.</li> </ul>				
	<ul> <li>Ensure aquaculture projects are in accordance with state regulations.</li> <li>Develop water quality standards.</li> </ul>				
	Make it a requirement for all new aquaculture projects to undergo an FIA before approval.				
	Work with the Environmental Quality Protection Board to ensure consistent water quality monitoring of the aquaculture sites.				
	Create guidelines that require aquaculture enterprises to be self-regulating industries.				

80

 $(\mathbf{C}$ 



#### **Goal 3: Cultural and Historical Preservation**

#### **Description of Management Issue**

The RISL is an area with a rich cultural history, and holds important cultural value for Palau. The Rock Islands were inhabited for centuries, and the people of Koror and other areas of Palau can trace their

ancestry back to the area. The Rock Islands contain many cultural sites and features that are hundreds to thousands of years old, including the remains of stone villages, cave burial sites, and rock art (see Chapter 5). The cultural importance of the area was recognized with its inscription as a UNESCO World Heritage site. The RISL also played an important part in the more recent history of WWII, with many historic relics remaining from battles fought in the area.



The Koror State Department of State and Cultural Affairs (KSDSCA) is responsible for protecting and preserving cultural and historical properties/features within Koror. A permitting and fee system acts to restrict all access to historical and tangible cultural properties. However, much work needs to be done to protect and preserve the RISL's cultural and historical features and sites, particularly from threats such as environmental weathering, natural disasters and human activities. Under this Management Plan, KSDSCA will undertake management actions that will lay the foundation of future preservation work, including the creation of State registries, plans and protocols for managing these properties. It is important to develop these components, and build the capacity of KSDSCA, in order to undertake more specific rehabilitation and preservation action plans.

The preservation of traditional cultural sites and features in the area will be an important part of management in the coming decades. Although most cultural sites/features have been mapped and registered with the national registry, it is important to develop a Koror State registry of sites, so that the State can better control and manage cultural properties. This Management Plan calls for the creation of that State

registry, and a timeline for registering key sites. Many cultural sites/features are also in critical need of rehabilitation, and currently there has been little work done in this area. It is important that these sites, which link communities to the past, are included as a management priority, so that they can be preserved for future generations to appreciate. This Management Plan therefore aims to begin the process of preservation and restoration, with plans for restoration of at least three sites.







The strength of the community's cultural connection to the area is also an issue which managers are concerned about enhancing. Many people still use the area for culturally important activities such as fishing and gleaning, but people no longer live in the Rock Islands. It is felt that some of the cultural values, stories and traditions of the Rock Islands have become lost or less valued by communities over time. Management actions seek to assess and enhance the way people with traditional ties to the RISL value the area, including through school programs and educational campaigns. Koror State will also work to compile and share oral traditions from the RISL as part of these awareness campaigns.



It is also important to preserve and manage the WWII historic relics within the area. Limited work has been done to identify, register and protect these historical relics and sites. Management actions in this plan will focus on developing a State registry for historical features, and protocols and plans for protecting and handling relics. Historical relics from WWII include unexploded ordnance, which pose significant safety issues for both locals and visitors, and require plans to deactivate and remove any threats.





#### **Management Actions**

#### Table 3. Cultural and Historical Preservation Management Actions

#### **Cultural and Historical Preservation Management Actions Objectives** Actions By 2014 Koror State Government Establish a Koror State registry for all cultural sites and features, and establish a timeline for the inclusion of cultural sites/features in the RISL. has developed a program for protecting and rehabilitating cultural Establish a timeline for the inclusion of the remaining unregistered cultural sites/features in sites and features in the RISL, the RISL into the National registry. including the creation of a State Work with Bureau of Arts and Culture to develop protocols and plans for maintaining and registry, and the development of rehabilitating cultural sites. protocols and plans. By 2016 at least three village sites Conduct survey to assess village sites and prioritize for rehabilitation. that are in critical need of care or Koror State Department of State and Cultural Affairs to work with Bureau of Arts and rehabilitation have been identified Culture to develop a rehabilitation plan for each site, and build capacity to implement the and a plan for their rehabilitation plans. developed. Develop and implement communication outreach on efforts to rehabilitate village sites. By 2015 50% of the traditional Conduct social survey in 2013 to gauge awareness about the RISL's cultural value (partner cheldebechel of Koror have access with organizations such as Palau Conservation Society to conduct this survey). to information on and value the Work with Bureau of Arts and Culture to collect documented oral traditions within the RISL. importance of the RISL to Koror's Develop awareness materials/education programs for the RISL, including the sharing of oral cultural heritage. traditions collected from the RISL. Implement outreach activities (radio, TV, community activities etc) in partnership with established programs by partners such as Palau Conservation Society, Palau Visitors Authority, Palau International Coral Reef Center, Belau National Museum. Incorporate cultural traditional place names and species names into maps, signage and everyday use to revive the traditional bond to places (as opposed to foreign/ English names currently used). ✤ Work with traditional leaders to document place names and create new names for areas where names may not exist. • Work with key stakeholders to consider a revision of the name of the RISL, to reflect cultural values, and a name that is Palauan. Expand on existing youth and school programs to include more activities and information related to the RISL's cultural value. Conduct social survey in 2015 to assess if people's awareness about the RISL's cultural value has increased. By 2014 Koror State Government Establish a Koror State registry for all historical relics and sites, and develop a timeline for has developed a program for the registration of key historical sites. protecting and preserving historical Conduct survey to identify key historical sites and their current state, including the presence relics/ sites in the RISL (i.e. WWII of any unexploded ordnance from WWII sites. relics), including the creation of a Develop a plan to preserve and or/ increase the safety of the RISL's historic sites, including: State registry, and the development of protocols and plans. ✤ Arrange for the removal of unexploded ordnance from WWII sites. Develop guidelines so that any work done by outside organizations/ Governments is done with prior Koror State approval, and information is reported back. Co-ordinate with the office of the President of the Republic of Palau to secure the return to Koror State historic era properties that are controlled through the Palau Lagoon Monument Act. By 2016, a permanent exhibit Koror State work with Belau National Museum to create the capacity and space to develop a depicting RISL and Koror State section dedicated to the RISL at the museum. cultural traditions and historic era is Koror State Department of State and Cultural Affairs to work with the Belau National established at the Belau National Museum and other relevant agencies to gather information, stories and pictures about the Museum. cultural traditions and historic era in the RISL, and create exhibits.

JE X



### **Goal 4: Tourism, Recreation, and Economic Enhancement**

#### **Description of Management Issue**

The RISL is the foundation of Palau's tourism industry, and as such is of extreme economic importance. The vast majority of tourism in Palau occurs within the RISL, and the area is the main attraction that visitors come to see. Therefore tourism is a very important component to be considered in managing the area. It is important to ensure that tourism is of a world class standard that meets visitor expectations, and is developed and expanded to continue to attract tourists and the associated economic revenue. Tourism in the area is primarily focused on marine based activities such as diving and snorkeling. Several objectives in this Management Plan address the need to expand tourism into other areas, such as cultural tours and terrestrial activities such as bird-watching tours.





**RISL.** Photo by Tiffany Harrison.

It is important to ensure that tourism within the RISL does not impose negative impacts, particularly to natural ecosystems. Increasing numbers of visitors and types of recreational activities have led to safety, congestion and environmental concerns. Many of the activities within this plan relating to tourism therefore create regulations and guidelines that aim to effectively improve and control tourism, and to ensure tourism in the RISL is sustainable and has minimal environmental impact.

The RISL is also a key recreational area for locals, and it is important that local-only sites and facilities are maintained for the community to use. However, some local sites are not maintained by local visitors in the best condition, and best management practices for low impact use must also be promoted.






The RISL is zoned as a conservation area, and is therefore largely undeveloped, with very little direct impact from infrastructure, construction, and development activities. However, situated on the outer edges of the RISL are aquaculture sites, a sand mining operation, and an interactive dolphin facility, Dolphins Pacific. This Management Plan calls for the creation of a zone where these activities will be restricted to,

called the Special Management Zone (SMZ). It is important to ensure that development is allowed only within the SMZ, and that these activities are prohibited in the wider area of the RISL. Within the main RISL conservation area, some infrastructure may also be required to be built on the Rock Islands to support tourism and local recreation. This therefore must be effectively regulated and controlled to ensure minimal impact. Development on the main inhabited islands of Koror, outside of the RISL management area, may also have environmental impacts on the RISL, and as such should be managed and monitored.



Another important management issue in the RISL is boating. It is an essential part of daily life, and motorboats are used both privately for fishing and other recreational activities, and commercially by tourism and fisheries industries. Large commercial container ships, yachts, and personal watercraft, including jet skis, also have restricted passage through the RISL. The growing number of boats and type of boating activities has raised concerns over the environmental impact these activities are having, as well as safety issues. There is also a pressing need to manage the mooring and anchoring of vessels in the RISL. Management actions focus on developing regulations to address these concerns, and ensure safe, low impact boat use, including the development of a State boat operators license, regulations for mooring/anchoring, and the permitting of commercial boating activities.





#### **Management Actions**

20

♥≥●₹₹₿₢

### Table 4. Tourism, Recreation, and Economic Enhancement Management Actions

**= (**()

A

714

25

C

212

07

Tourism, Recreation, and Economic Enhancement Management Actions			
Objectives	Actions		
Enhance tourism guidelines	Implement tour guide certification program by 2013.		
and regulations and ensure that tour operators and tour guides are in compliance with these.	Create a staff position within Koror State dedicated to tourism, responsible for the tour guide certification program, the enforcement of regulations and guidelines, liaison with tour operators, and the development of new tourism ventures.		
• By 2015 all tour operators	Review and enhance tourism regulations, guidelines and standards.		
are familiar with and are implementing tours	Make it a requirement that all tour guides have adequate English and/or Palauan language skills.		
according to the tour guide certification program.	All tour guides must pass a standard language test as part of the tour guide certification program.		
	Establish regulations by 2014 for Ongeim'l Tketau, Jellyfish Lake.		
	Conduct survey in 2015 of current tour operators and tour guides to assess awareness and adherence to tourism guidelines.		
	Create enforcement and monitoring programs to ensure that tour operators are in compliance with regulations.		
	<ul> <li>Create a fine system for non-compliance to regulations and negative practices.</li> </ul>		
	Create an incentive program, including an award system, for tour operators to reward good operating practices.		
	Explore feasibility of developing a special 'eco-friendly operator accreditation' to reward environmentally conscious operations, including restaurants that comply with wildlife regulations (with any breach of regulations resulting in loss of accreditation).		
	Work with relevant organizations to publicize tourist activity areas and regulations, including user fee information, through brochures, maps, posters, radio, and television.		
By 2016 tour operation	Develop guidelines and regulations which minimize visitor impacts on tourist sites including:		
guidelines and plans to ensure	<ul> <li>Rotational systems of tourist area use.</li> </ul>		
sustainable and low impact tourism have been developed.	<ul> <li>Designate new tourist sites to allow for rotational site use and to reduce the pressure on existing sites.</li> </ul>		
	<ul> <li>Temporary/ seasonal site closure.</li> </ul>		
	<ul> <li>Restrictions on tourist numbers/ tour boat numbers.</li> </ul>		
	Regulate diving and snorkeling activities in the RISL to reduce site congestion, reduce damage to corals and other marine organisms, and increase site safety.		
	<ul> <li>Assign SCUBA certification levels for key dive sites.</li> </ul>		
	<ul> <li>Establish regulations protecting manta feeding/cleaning zones of high aggregation.</li> </ul>		
	<ul> <li>Control fish feeding activities.</li> </ul>		
	<ul> <li>Limit fish feeding sites.</li> </ul>		
	<ul> <li>Control the amount and type of food given.</li> </ul>		
	<ul> <li>Develop regulations regarding visitor behavior at cultural and historical sites.</li> </ul>		
	Partner with relevant agencies to conduct environmental surveys/ research to assess:		
	<ul> <li>Environmental impacts of tourism in the RISL.</li> </ul>		
	Conduct regular monitoring of key dive sites to assess long-term impacts from divers and snorkelers.		
	Conduct research into tourist use and impacts of tourists at Jellyfish Lake.		
	<ul> <li>Support research to determine the impacts of diver disturbance on fish spawning activities.</li> </ul>		
	♦ Carrying capacity of sites.		
	<ul> <li>Seasonal vulnerability of important species within sites.</li> </ul>		
	Continue socio-economic surveys of tourism use in the RISL.		



	Economic Enhancement Management Actions			
Objectives	Actions			
	Create and enforce guidelines for future development/construction of tourist facilities, including energy use and supply.			
	<ul> <li>Ensure newly developed tourist sites are multi-purpose, to limit the number of new sites needed, thereby limiting the impact of development in the RISL.</li> <li>E.g. Develop new cultural sites in conjunction with new bird-watching tourism.</li> </ul>			
	Work with relevant agencies to develop educational and awareness material for tourists and locals explaining the environmental and cultural significance of the RISL and how they can help protect it.			
	Develop a litter awareness campaign to encourage all visitors to the RISL to reduce the amount of trash they produce and take all trash with them when they leave, including food scraps and cigarette butts.			
Strengthen and enhance the	Identify cultural sites to be tourist attractions.			
cultural aspect of Koror State's	Build infrastructure to support visitors.			
RISL visitor experience. ✤ By 2015 the cultural	Koror State Department of State and Cultural Affairs to develop cultural heritage tourism guidelines and training.			
heritage of at least three tourism sites have been	Koror State Department of State and Cultural Affairs to develop cultural site maintenance plan.			
identified and developed as part of the RISL visitor experience.	Locate visitor arrival points and facilities away from the immediate environs of cultural sites to minimize site degradation from trash dumping, foot traffic and the construction and maintenance of tourist structures.			
<ul> <li>By 2015 cultural heritage training for tour guides has</li> </ul>	Develop interpretive and other signage in the Palauan and English languages to educate and inform visitors about the site and appropriate behavior within the site.			
been developed and	Promote the importance and value of cultural heritage tours to operators.			
incorporated into the tour	Conduct FAM tours for operators.			
<ul> <li>guide certification program.</li> <li>By 2016 at least 25% of tour operators in the RISL</li> </ul>	Work with Palau Visitors Authority, Belau Tourism Association and others to promote cultural heritage tours to visitors.			
have integrated traditional cultural resource tours into their tour programs.	Conduct survey in 2016 to assess the number of tour operators which have integrated traditional cultural resource tours into their programs, and their adherence to tour guide training recommendations.			
<ul> <li>Promote the historical aspect of Koror State's RISL visitor experience.</li> <li>By 2015, guidelines and training for tour operators have been developed concerning historical sites, and incorporated into tour guide training.</li> </ul>	Identify historical sites/features to be tourist attractions.			
	Develop historical tourism guidelines and training, and incorporate into tour guide training.			
<ul> <li>Strengthen and enhance the natural aspect of the RISL visitor experience.</li> <li>By 2016 new nature-based tourism ventures are under development, particularly regarding the opportunity to build a bird-watching tourist market.</li> </ul>	Work with Belau National Museum and Palau Visitors Authority to develop bird-watching tourism in the RISL, including:			
	Tours in the RISL dedicated to bird-watching.			
	Tour operating guidelines and training specific to bird-watching.			
	An assessment of suitable sites for bird-watching.			
	Creation of new pathways, infrastructure, information signs, and species checklists for bird-watching sites.			
	• Note: this may be done in conjunction with the development of other new tourist sites, e.g. cultural sites.			
	Co-ordinate with Palau Visitors Authority to create tourist information dedicated to bird-watching.			
Maintain local resident	Identify new areas which could be developed as local recreational sites.			
access to the RISL and enhance the local Palauan visitor	Assess the accessibility and quality of facilities at local only sites, and develop a plan to construct and/or improve site facilities where necessary.			
experience/ recreational use.	Develop BMPs for local site use including:			



Tourism, Recreation, and	Economic Enhancement Management Actions
Objectives	Actions
<ul> <li>By 2016 facilities at key</li> </ul>	✤ Waste disposal.
local only sites have been	<ul><li>✤ Facilities use.</li></ul>
constructed and/ or	Regulations on what can be brought in and out (i.e. no plants and animals to be brought
<ul><li>improved.</li><li>✤ By 2016 develop best</li></ul>	in).
management practices	<ul> <li>Interactions with wildlife.</li> </ul>
(BMPs) for local site use.	<ul> <li>Anchoring and mooring of boats.</li> </ul>
	<ul> <li>Community maintenance and renovations, including the development of an "Adopt a beach" program.</li> </ul>
	Develop an education and outreach program to increase awareness about BMPs for local
De 2016 develop and anhance	recreational use of the RISL and the importance of respectful site use.
By 2016, develop and enhance regulations and monitoring to	Review and strengthen regulations to strictly control any future development in the RISL.
ensure that development in the RISL is strictly controlled,	Officially designate a Special Management Zone (SMZ) within the RISL which includes the sand mining operation site, aquaculture sites, and Dolphins Pacific.
while allowing necessary	<ul> <li>Regulate and control development within the Special Management Zone.</li> </ul>
infrastructure to support better management of the area.	Work with Environmental Quality Protection Board to establish strict controls and no- expansion limits for the current sand mining operation within the SMZ.
munugement of the urea.	<ul> <li>Establish a minimum water quality standard for the SMZ.</li> </ul>
	Establish measures to mitigate the impacts of activities that violate the minimum water quality standards, including fines.
	For all areas in the RISL outside of the SMZ development will be strictly controlled and limited to the construction of low-impact facilities.
	<ul> <li>Work with the Department of Public Works to create guidelines for construction and building of small scale facilities in the RISL.</li> </ul>
By 2016 develop/enhance regulations and monitoring for	Create a Koror State reporting system and review process for all proposed development activities in Koror State.
development in and around Koror to minimize degradation	Work with relevant departments to ensure that development in Koror is in adherence with regulations and the Environmental Impact Assessment (EIA) process.
and pollution impacts in the RISL.	Partner with relevant agencies to conduct research/monitoring into the impacts of the Malakal
KISL.	sewage outfall on the marine environment.
	Partner with relevant agencies to conduct more detailed monitoring/research to determine the impacts of the M-dock rubbish dump on the surrounding ecosystem (plants and animals).
By 2016 regulations and	Establish regulations for vessels entering and mooring/anchoring in Koror State waters.
guidelines have been developed to ensure boating safety and minimize the impact of boating activities in RISL waters, including the mooring/anchoring of vessels.	Create partnerships with relevant agencies to manage visitor boat numbers/traffic and improve existing regulations for motorboat registration.
	<ul> <li>By 2015 conduct a socio-economic assessment on waste disposal for resident and visitor vessels.</li> </ul>
	<ul> <li>Create waste disposal regulations and fees.</li> </ul>
	Establish and promote regulations for anchoring to reduce the loss and degradation of coral reefs.
	Develop a formal procedure and task force (including Palau International Coral Reef Center, Environmental Quality Protection Board, Attorney General, Coral Reef Research Foundation, States) to deal with ship groundings within the State (including legislation if necessary).
	Develop a formal procedure to deal with oil spills within the State.
	Establish standard search and rescue/recovery procedures within the State.
	Work with the National Government to develop a State boat operator's license.
	Work with Division of Transportation, Marine Law and other National Government agencies to define boat channels and/ or implement speed restrictions in areas that have high boat activity, diving/snorkeling activities occur, are ecologically significant or sensitive.
	Develop and implement comprehensive water safety regulations for Koror State to increase the safety and quality of all water activities and tours in the RISL.
	Identify partners to help with the removal of abandoned vessels.



#### **Goal 5: Koror State Government Institutional Capacity Development**

#### **Description of Management Issue**

The management of the RISL is a complex task, involving the co-ordination and implementation of the large number of activities called for in the Management Plan. In order to effectively manage all aspects of the RISL, it is important that the capacity of the lead agency, Koror State Department of Conservation and Law Enforcement (KSDCLE), is also addressed in this Management Plan. KSDCLE has been effectively managing and engaging in surveillance and enforcement for almost two decades. However, the increased challenges and complexity of the management efforts required under this Management Plan should be matched by a development of internal capacity. The inscription of this area as a UNESCO world heritage site also places the management of this area under international scrutiny. This plan therefore aims to address a range of activities which will help KSDCLE and other Koror State departments manage the RISL and implement the plan.

Since the 1960's Koror State has been active in passing legislation to control activities within the RISL. It is important, however, that legislation is updated to reflect new activities, resource uses and pressures, and management concerns. There are a number of regulations which need to be revised, and a number of new regulations which need to be drafted. There is also a need to develop zones for activities and resource use, particularly relating to fisheries and development.

The ability to effectively monitor and enforce those regulations is also vital. Faced with a large management area, the range of regulations to enforce, and the number of different resource uses, ensuring legal compliance within the RISL is a major undertaking. The Management Plan aims to enhance the capacity for effective enforcement, by reviewing and developing new enforcement and surveillance activities and tools, and by focusing on ensuring that the rangers program is adequately staffed and resourced to meet new management challenges.



28

Koror State must also continue to focus on developing communication and strong working relationships with partnering agencies involved in management activities, and with key stakeholders, including the tourism industry, fisheries groups, and the wider community. This is essential not only for the effective implementation of this Management Plan, but also for long-term management, and community engagement and compliance. The engagement of the agencies involved in management and research in the area is essential to ensure maximization and co-ordination of efforts, so that any work in the RISL is integrated and strategic. The engagement of key stakeholders is essential to ensure voluntary compliance and good will. Koror State Government will also engage with national, regional and international programs that can help enable better management at the site level, such as the Palau's Protected Area Network.

#### **Management Actions**

▓ऺॷ≥∙ड़ढ़ॗॷ⊘॒

### Table 5. Koror State Government Institutional Capacity Development Management Actions

MI

1

## Koror State Government Institutional Capacity Development Management Actions

Y

源文

JS

T

\*\*C

Koror State Government	Institutional Capacity Development Management Actions				
Objectives	Actions				
By 2016, regulatory and legislative frameworks for	Review and update the effectiveness of current regulations relating to management in the RISL, including but not limited to:				
management in the RISL have	<ul> <li>Fishing License.</li> </ul>				
been reviewed and, where	<ul> <li>Rock Islands Conservation Act.</li> </ul>				
appropriate, improved.	Amend Koror State Public Law No. K6-121-2001 regarding the monetary value of damage to coral reef ecosystems located in Koror State's Waters, to include the use of settlement funds to cover legal costs and site restoration efforts (if required), and develop regulations to enforce the act.				
	<ul> <li>Amend boating regulations and licensing.</li> </ul>				
	<ul> <li>Municipal ordnance 49/69.</li> </ul>				
	✤ Amend the curfew law.				
	<ul> <li>Amend the air rifle regulations.</li> </ul>				
	Amend photo permit legislation.				
	Identify gaps/weakness in current regulations and work to create new legislation and regulations, including but not limited to:				
	Create a mandate requiring that all research in the RISL is reported to a centralized database within Koror State Government, and recommendations are provided to help inform management.				
	<ul> <li>Create procedural guidelines for dealing with emergency situations.</li> </ul>				
	Create regulations that state that all commercial activities carried out in the RISL must be permitted by Koror State.				
	Identify where there are exemptions to the regulations, and ensure that there are strict guidelines where this applies. For example:				
	<ul> <li>Ensure that all harvesting of timber in the RISL in cases exempted from the ban (i.e. for cultural purposes) are approved by Koror State Government and follow established guidelines.</li> </ul>				
By 2016 the capacity of Koror State Government to effectively carry out	Review the effectiveness of enforcement and surveillance activities. Maintain all effective enforcement activities, and where regulations are not being adhered to, assess strategies to improve enforcement.				
enforcement and surveillance	Full implementation of Ngemelis Outpost and replication at other sites.				
activities in the RISL has been enhanced.	Establish a database for boat registration/visiting vessels, citations, aquaculture, and research permits.				
	Establish a secure VHF channel.				
	Work with other states which share boundaries with Koror State to develop regulations to protect important cross- border areas, such as the German Channel, by coordinating and supporting enforcement of regulations in Koror and neighboring state waters.				
	Improve the capacity of Koror State Conservation and Law Enforcement to carry out enforcement and surveillance activities.				
	<ul> <li>Review and improve the training of State Rangers.</li> </ul>				
	<ul> <li>Ensure adequate staffing and technical support.</li> </ul>				
	<ul> <li>Ensure adequate capacity so that other commitments, such as monitoring community events, do not interfere with operational capabilities within the RISL.</li> </ul>				
	<ul> <li>Deputize select Rangers to enhance enforcement authorities where needed.</li> </ul>				
	<ul> <li>Establish Standard Operating Procedures (SOPs).</li> </ul>				
	<ul> <li>Establish a department-wide staff ranking system.</li> </ul>				

0

>₩₹≈=€₩-&

`₹∎≦₩\_&

(C



Koror State Government	Institutional Capacity Development Management Actions			
Objectives	Actions			
	Ensure necessary equipment (such as GPS, cameras, SCUBA gear) are acquired, and expand facilities.			
	Develop procedures for permitting processes and exemptions (e.g. visitor permits, filming permits).			
By 2016, Koror State Government has worked to	Identify organizations which will be implementing specific activities, and engage them to carry out required tasks.			
strengthen relationships and communication with	Establish Memorandum of Agreements (MOAs) with organizations involved in the implementation of activities.			
organizations involved in the implementation of activities, and with key stakeholders/	Strengthen the partnership with key organizations which will be instrumental in the long-term management of the RISL.			
resource users.	Work with key organizations to ensure they have sufficient capacity to carry out tasks by the dates required.			
	Develop protocols for issues which are cross-jurisdictional and involve several agencies or levels of Government.			
	Strengthen communication between internal and external key partners, including the sharing of key information/data.			
	Develop and maintain a database for all information relevant to the RISL.			
	Create a website dedicated to the RISL to allow for the effective sharing of information, including visitor information, reports, regulations and zones, maps, links to partners, and ongoing projects.			
	Strengthen the relationship with tour operators, including:			
	Continue to strengthen communication and cooperation between Koror State and tour-operators through regular meetings, and liaison with tourism related agencies/bodies.			
	Work with tour-operators to develop a coral reef monitoring program to assess diver and snorkeler impacts on key dive and snorkel sites, increase environmental awareness, and strengthen relationships between the government and tourism industry.			
	Strengthen the relationship with fisheries co-operatives and fishermen associations.			
	Identify key stakeholders/ resource users for the RISL, and work to include them in the management process.			
	By 2013 conduct socio-economic surveys to identify key resource users and stakeholders.			
	By 2014 involve identified stakeholders in the 2 year review process/ community consultation.			
By 2016 establish links with other management programs at a national, regional and international level to better manage the RISL.	By 2013 designate <i>Ngerumekaol</i> Protected Area and <i>Ngerukewid</i> Islands Wildlife Preserve to become part of the Protected Areas Network (PAN), and consider			
	designating other sites to PAN. By 2013 develop the administrative capacity to meet requirements as a United Nations Educational, Scientific, and Cultural Organization (UNESCO) World Heritage Site, including reporting.			
	Coordinate with Palau International Coral Reef Center, Belau National Museum and other organizations for monitoring and reporting required by UNESCO and the World Heritage Committee and its relevant advisory bodies.			
	Establish a UNESCO World Heritage Site visitor information kiosk and displays, integrated as part of existing visitor centers (Belau National Museum, Palau International Coral Reef Center).			
	Investigate the feasibility of linking the RISL to other regional and international conservation programs.			



## **Chapter 3: Implementation of the Management Plan**

## **Current Administration and Coordination of the RISL Management Area**

Koror State Government is responsible for and has jurisdiction over the entire RISL Management Area. The Koror State Department of Conservation and Law Enforcement, founded in 1989, is responsible for day-to-day management and co-ordination of activities within the RISL, as well as enforcing all State laws. The department consists of trained rangers that are responsible for law enforcement and surveillance, a Rock Islands Facelift Program, locally known as the "Beach Boys Program", which is responsible for maintaining the tourist activity areas in the RISL, and a Coastal Resources Management Office.



The department currently has 53 staff: the Director; a coastal resources manager; a Rock Islands development officer; 22 rangers; 14 beach boys; 2 conservation officers; 7 security staff; 2 mechanics; and 3 administrative staff. The staff are located in two offices: the ranger station at Malakal, and the coastal resources management office in the State Capital Building.

In order to effectively implement and co-ordinate the increased management efforts that this plan details, the capacity of Koror State needs to be developed, which is addressed in Goal 5 of this Management Plan.



## **Partner Organizations and Departments**

The effective implementation of the RISL Management Plan will depend upon the involvement and cooperation of numerous partnering departments and organizations. KSDCLE will need to work to strengthen existing collaborations and develop new partnerships. The department will need to work to support and coordinate the implementation of activities, and ensure that partners are capable of implementing the activities for which they are responsible within the given time frame. The effective co-operation of partners, and therefore the effective management of the RISL, will require concerted efforts to strengthen effective communication. Activities within Goal 5 address these needs.

There are many management activities within the plan that will be primarily implemented by external organizations, such as the research components (see Table 6; list of external partners). The list of partnering organizations currently identified under this plan is not exhaustive, and more partners are likely to be involved once implementation of specific activities has begun. Some partners will be involved in very limited and specific activities, whereas others, such as the Palau International Coral Reef Center, will be key partners that will assist in managing the RISL in the long-term. Koror State recognizes that some partners will need help to be able to fulfill their responsibilities under this Management Plan, and will have to work closely with those organizations to build their capacity. For activities where several partner organizations are involved, such as some of the marine research involving the Palau International Coral Reef Center, the Coral Reef Research Foundation, and the Bureau of Marine Resources, it will be important to co-ordinate all efforts. Koror State will be promoting the ongoing collaboration of organizations which are jointly involved in implementing activities, so that communication is clear and organizations can effectively work together.

Although the KSDCLE is primarily responsible for the implementation of the plan, other Koror State departments will be involved or take the lead in implementing specific activities (see Table 6; list of Koror State departments and authorizes/bodies). KSDSCA will lead management activities under Goal 3, Cultural and Historical Preservation. KSDSCA will need to take a more proactive management approach in light of the additional responsibilities as detailed under this Management Plan.

Koror State will also need to work closely with other states, and with various National Government ministries and divisions, particularly in regards to issues which are cross-cutting and are nationally significant (see Table 6; list of external partners).

32

# Koror State Government departments and authorities/bodies responsible for implementation of activities

Koror Planning Commission Koror State Department of State and Cultural Affairs (KSDSCA) Koror State Department of Conservation and Law Enforcement (KSDCLE) Koror State Department of Public Works (KSDPW) Koror State Department of Treasury Koror State Legislature (KSL) Koror State Public Lands Authority (KSPLA) Koror Traditional Leaders Legal Counsel Office of the Governor

#### External partners responsible for implementation of activities

TRUC

Aimeliik State Government Airai State Government Attorney General (AG) Aquaculture association Bureau of Arts and Culture (BAC) Bureau of Marine Resources (BMR) Belau National Museum (BNM) Bureau of Public Safety (BPS) Belau Tourism Association (BTA) Bureau of Agriculture (BOA) Capital Improvement Project (CIP) Chamber of Commerce (COC) Cleared Ground Demining (CGD) Coral Reef Research Foundation (CRRF) Deutsche Gesellschaft für Technische Zusammenarbeit (GIZ) Division of Environmental Health (DEH) Division of Fish and Wildlife (DFW) Division of Immigration (DOI) Division of Marine Law Enforcement (DMLE) Division of Transportation and Communication (DTC) Dr. Joel Miles Environmental Quality Protection Board (EQPB) Fishermen's associations Fish markets Fishing companies Local Markets Mandy Etpison Ministry of Natural Resources, Environment and Tourism (MNRET) Ministry of Education (MOE) Ministry of Justice (MOJ) Ministry of State (MOS) Ministry of Health (MOH) Office of Environmental Response Co-ordination (OERC) PALARIS (Palau Automated Land and Resource Information System) Palau Clam Association (PCA) Palau Community College - Co-operative Research and Extension (PCC-CRE) Peleliu State Government Palau International Coral Reef Center (PICRC) President of the Republic of Palau Palau Sports Fishing Association (PSFA) PVA (Palau Visitors Authority) Ron Leidich School groups Seabees Secretariat of the Pacific Community (SPC) Scripps Orbit and Permanent Array Center (SOPAC) The Environment Inc. The Nature Conservancy (TNC) Tour operators Tri-org (BTA, PVA and Palau Chamber of Commerce) US Navy Water Sewer Corporation

W D



## **Implementation Strategies**

The activities of this Management Plan, which work towards achieving clear objectives under the management goals, fall under several different components when it comes to their actual implementation. The implementation strategies are: research and monitoring; management programs and specific action plans; regulations and guidelines; enforcement and surveillance; and education and communication outreach. These five implementation strategies group together similar types of activities, for ease of management operations (see Tables 6).

Implementation strategies, responsibilities and partners					
Objectives	Actions	Implementation Strategy	Responsibility: Koror State Government (KSG) or partner (P)	Lead KS department	Partnering agencies
<b>Goal 1: Biodiversity</b>	/Natural System Health Enhancement	t			
By 2015 surveys of valuable food fish in the RISL are conducted.	<ul> <li>Conduct survey of valuable food fish species, including fish habitats.</li> <li>Focus on highlighting critical, high diversity and degraded habitats.</li> <li>Focus on fish spawning aggregations.</li> </ul>	Research and Monitoring	Р		PICRC, PALARIS, CRRF, fish markets
	Work with Bureau of Marine Resources and fishermen's associations to identify traditionally known important habitats.	Research and Monitoring	KSG, P	KSDCLE, Koror Traditional Leaders	BMR, TNC, fishermen's associations, fish markets
By 2016 management in the RISL is informed by data, such as the findings and recommendations of the fish surveys and monitoring of existing Marine Protected Areas (MPAs).	Develop specific action plans for habitats showing degradation or poor health.	Management Programs and Specific Action Plans	KSG	KSDCLE	
	Develop specific action plans for identified critical habitat, including fish spawning aggregation sites.	Management Programs and Specific Action Plans	KSG	KSDCLE	
	Continue monitoring of species health and abundance at Marine Protected Area monitoring sites to assess the effectiveness of protected areas.	Research and Monitoring	Р		PICRC, CRRF
By 2016 biological baseline data within the RISL has been developed,	By 2015 create a database of all relevant scientific knowledge about the RISL to identify critical knowledge gaps and use existing data to inform policy.	Research and Monitoring	KSG, P		PALARIS, BNM
focusing on key terrestrial and	Conduct turtle nesting and population surveys.	Research and Monitoring	KSG, P	KSDCLE	BMR, PCS
marine species.	Conduct dugong habitat survey.	Research and Monitoring	Р		BMR, CRRF, Mandy Etpison
	Conduct survey of sea cucumber populations.	Research and Monitoring	Р		BMR, PICRC

34

#### Table 6. Implementation strategies, responsibilities and partners

Objectives	Actions	Implementation Strategy	Responsibility: Koror State Government (KSG) or partner (P)	Lead KS department	Partnering agencies
	Conduct bird diversity survey in the RISL.	Research and Monitoring	P		BNM
	Conduct vegetation survey in the RISL. Focus on rare and/or endemic species.	Research and Monitoring	Р		Bureau of Agriculture
	Conduct ant diversity survey in the RISL.	Research and Monitoring	Р		BNM
	Continue monitoring and surveys of marine lakes, including monitoring of invasive species, pollution and weather.	Research and Monitoring	Р		CRRF
By 2015 the effectiveness of protected areas in the RISL has been strengthened, by creating new Conservation Areas, and promoting the importance of protected areas to the community.	Establish a "wildlife preserve" at <i>Kmekumer</i> Islands for the protection of Hawksbill nesting beaches, nesting turtles and eggs.	Regulations and Guidelines	KSG, P	KSDCLE, KSL, Office of the Governor	BMR, fishermen's associations
	Establish a protected area for known spawning site for <i>kemedukl</i> (humphead parrot fish).	Regulations and Guidelines	KSG, P	KSDCLE, KSL, Office of the Governor	PICRC, CRRF
	Implement a public awareness campaign to promote the importance and benefits of protected areas for the community, to ensure greater compliance and effectiveness of these conservation areas.	Education and Communication Outreach	KSG, P	KSDCLE	Rare
By 2016 strategies have been developed to enhance the resilience of ecosystems in the RISL to climate change.	Continue and expand research on key stresses/ threats from climate change.	Research and Monitoring	Р		PICRC, CRRF, TNC
	Conduct research into the resilience of ecosystems to climatic stressors.	Research and Monitoring	Р		PICRC, TNC
	Conduct research to assess current non-climatic stresses and threats to ecosystems, and conduct vulnerability assessments.	Research and Monitoring	Р		PICRC
	Create action plans to reduce identified non-climatic stresses, to enhance ecosystem resilience.	Management Programs and Specific Action Plans	KSG, P	KSDCLE	PICRC
	Identify best management practices (BMPs) for dealing with shoreline erosion in other similar ecosystems, and investigate the feasibility of implementing action plans based on these BMPs.	Management Programs and Specific Action Plans	KSG, P	KSDCLE	EQPB, CRRF, CIP, OERC, SPC/GIZ, SOPAC
	Continue support of the long-term program to monitor shoreline erosion.	Research and Monitoring	KSG, P	KSDCLE, KSDPW	CRRF, SPC/GIZ, SOPAC
By 2016 strategies and plans have been developed and implemented	Develop and begin implementation of a comprehensive and practical biosecurity (prevention and rapid response) plan for the RISL.	Management Programs and Specific Action Plans	KSG, P	KSDCLE	Bureau of Agriculture, The Environment Inc., Dr. Joel Miles, PC

Objectives	Actions	Implementation Strategy	Responsibility: Koror State Government (KSG) or partner (P)	Lead KS department	Partnering agencies
to prevent the establishment of new terrestrial or marine invasive species, and reduce the distribution and area covered by existing invasive species in the RISL.	Conduct survey of major invasive terrestrial species to assess priority problems.	Research and Monitoring	KSG, P	KSDCLE	Bureau of Agriculture, The Environment Inc., Dr. Joel Miles
	Assess and regularly monitor the distribution and area covered by invasive plant species on the Rock Islands.	Research and Monitoring	Þ		Bureau of Agriculture, Dr. Miles,
	Develop opportunistic monitoring and response plan for identified marine invasives.	Management Programs and Specific Action Plans	Р		CRRF, PICRC, tour operators
	Develop and implement programs to manage/control priority invasive species in the RISL, including reporting systems and response strategies.	Management Programs and Specific Action Plans	KSG, P		PCS, Bureau of Agriculture, Dr. Miles, BMR, National Invasive Species Committee
	Continue efforts to control the populations of Crown of Thorns Starfish within the RISL.	Management Programs and Specific Action Plans	KSG, P	KSDCLE	Ron Leidich, Tour operators, school groups
	Train the rangers and beach boys to identify and remove invasive terrestrial plant species, particularly from tourist areas and areas around picnic huts.	Management Programs and Specific Action Plans	KSG, P	KSDCLE	Tour operators, BOA, Dr. Joel Miles
	Continue rat control programs in the RISL to reduce rat populations.	Management Programs and Specific Action Plans	KSG, P	KSDCLE	Division of Environmental Health, PCS
	Remove invasive plant species from the RISL and regularly re-visit areas to monitor for and remove new growth.	Management Programs and Specific Action Plans	KSG	KSDCLE, KSDPW Cheldebeche l of Koror, Scout program, KSDSCA	
	Develop outreach and education programs to increase awareness of all regulations relating to plants and animals in the RISL.	Education and Communication Outreach	KSG, P	KSDCLE	PCS
	and Commercial Fisheries Improvem				
<ul> <li>Ensure fisheries are sustainable by decreasing overall fishing pressure in the RISL.</li> <li>By 2016 Koror State Government has developed the</li> </ul>	Develop/enhance regulations for subsistence, customary and commercial harvesting of fish and invertebrates in the appropriate zones.	Regulations and Guidelines	KSG, P	KSDCLE	BMR, fishermen's associations, TNC, fish markets, PALARIS
	Develop harvesting restrictions for giant clams (e.g. through size and bag limits, moratorium on some species).	Regulations and Guidelines	KSG, P	KSDCLE, KSL, Office of the Governor	BMR, aquaculture association, local markets

Objectives	Actions	Implementation Strategy	Responsibility: Koror State Government (KSG) or partner (P)	department	Partnering agencies
institutional capacity to manage and regulate fisheries. ◆ By 2016 subsistence and commercial fishing and other extractive activities in the RISL are guided by zones and associated	Develop State regulations for fishing gear and practices (e.g. net types) to address gaps in National regulations.	Regulations and Guidelines	KSG, P	KSDCLE, Office of the Governor, KSL	Division of Fish and Wildlife, fishermen's associations
	<ul> <li>Develop fishing regulations for tourists, with a permit for catch and release, and a separate permit allowing a limited catch to be kept.</li> </ul>	Regulations and Guidelines	KSG, P	KSDCLE, Office of the Governor, KSL	Division of Fish and Wildlife, BMR , fishermen's associations, tour operators, BTA, PVA
	Develop a Fisheries Impact Assessment (FIA) procedure for Koror State.	Regulations and Guidelines	KSG, P	KSDCLE, KSL, Legal Counsel	EQPB, BMR
regulations.	Create fisheries zones in the RISL.	Regulations and Guidelines	KSG, P	KSDCLE, KSL, Office of the Governor	PICRC, BMR, CRRF, , fishermen's associations, DFW tour operators, BTA, PALARIS
	<ul> <li>Designate invertebrate no- harvesting zones in the RISL.</li> </ul>	Regulations and Guidelines	KSG, P	KSDCLE, KSL, Office of the Governor	PICRC, BMR, CRRF, fishermen's associations, TNC, PALARIS
	<ul> <li>Designate a tourists' fishing zone to limit the impacts by visitors.</li> </ul>	Regulations and Guidelines	KSG, P	KSDCLE, KSL, Office of the Governor	PICRC, BMR, CRRF, BTA, fishermen's associations, PVA, PALARIS
	Create clear no-take zones informed by the findings of the fish surveys and other information on critical/breeding habitat.	Regulations and Guidelines	KSG, P	KSDCLE	PSFA, PICRC, BMR, fishermen's associations
	Create guidelines for fishing tournaments, including exemptions to the usual zones.	Regulations and Guidelines	KSG, P	KSDCLE	PSFA, BMR, fishermen's associations
	Strengthen the regulations on commercial fishing within the reef, including the ban on foreign-owned fishing businesses and joint- commercial fishing ventures with foreign fishermen.	Regulations and Guidelines	KSG, P	KSDCLE	TNC, BMR, PSFA, fishermen's associations, fishing companies, fish markets
	Publicize harvesting regulations and conservation areas, including through the internet, brochures, posters, maps, newspaper, radio, television, and presentations and signs on docks or other public places.	Education and Communication Outreach	KSG, P	KSDCLE	PCS, PSFA, Tri- org



Objectives	strategies, responsibilities and p Actions	Implementation	Responsibility:	Lead KS	Partnering
Objectives		Strategy	Koror State Government (KSG) or partner (P)	department	agencies
	Develop and implement targeted awareness and education programs for resource users (including tourists) to increase their knowledge and understanding of the importance of fish resources and the reasons for regulations and restrictions, particularly focusing on the benefits of no-take zones to fisheries.	Education and Communication Outreach	KSG, P	KSDCLE	PSFA, Tri-org, PCS, PVA
By 2016 best management practices for key species are developed, including sustainable harvest	Partner with relevant agencies to undertake research into sustainable harvest levels, focusing on:	Research and Monitoring	Р		PICRC, BMR, TNC, PSFA, fishermen's associations, fish markets
rates and reseeding programs.	Investigate the feasibility and/or effectiveness of reseeding programs for key species such as rabbit-fish, trochus and/or grouper.	Research and Monitoring	KSG, P	KSDCLE	PCC-CRE, BMR
	Create a reseeding program for giant clams.	Management Programs and Specific Action Plans	KSG, P	KSDCLE	BMR, Palau Clam Association
	Create guidelines for captive breeding programs supplying reseeding stock, to prevent negative genetic impacts.	Regulations and Guidelines	KSG, P	KSDCLE	PCC-CRE, BMR
By 2016 aquaculture within the RISL is in	Legislature passes law to adopt aquaculture zone/s in the RISL to contain aquaculture within existing areas.	Regulations and Guidelines	KSG, P	KSDCLE, KSL, Office of the Governor	Palau Clam Association
accordance with Koror State Government aquaculture zones	Assess the number and status of existing aquaculture sites.	Research and Monitoring	KSG, P	KSDCLE	EQPB, PALARIS, Palau Clam Association
and regulations.	Develop aquaculture regulations for Koror State.	Regulations and Guidelines	KSG	KSDCLE, KSL	
	By 2016 regulations have been developed which cap the number of aquaculture sites and enterprises within the RISL.	Regulations and Guidelines	KSG	KSDCLE, KSL, Office of the Governor	
	Regulate the species which can be cultured.	Regulations and Guidelines	KSG, P	KSDCLE, KSL, Office of the Governor	BMR
	<ul> <li>Ensure aquaculture projects are in accordance with state regulations.</li> </ul>	Regulations and Guidelines	KSG	KSDCLE, KSDT, Legal Counsel	

Objectives	Actions	Implementation Strategy	Responsibility: Koror State Government (KSG) or partner (P)	Lead KS department	Partnering agencies
	Develop water quality standards.	Regulations and Guidelines	KSG, P	KSDCLE	EQPB
	Make it a requirement for all new aquaculture projects to undergo an FIA before approval.	Regulations and Guidelines	KSG, P	KSDCLE, Office of the Governor	BMR, Palau Clam Association
	Work with the Environmental Quality Protection Board to ensure consistent water quality monitoring of the aquaculture sites.	Research and Monitoring	Р		EQPB
	Create guidelines that require aquaculture enterprises to be self- regulating industries.	Regulations and Guidelines	KSG, P	KSDCLE, KSL	EQPB, BMR, Palau Clam Association
Goal 3: Cultural an	d Historical Preservation				
By 2014 Koror State Government has developed a program for protecting and	Establish a Koror State registry for all cultural sites and features, and establish a timeline for the inclusion of cultural sites/features in the RISL.	Management Programs and Specific Action Plans	KSG, P	KSDSCA	BAC
rehabilitating cultural sites and features in the RISL, including the creation of a State registry, and the	Establish a timeline for the inclusion of the remaining unregistered cultural sites/features in the RISL into the National registry.	Management Programs and Specific Action Plans	KSG, P	KSDSCA	BAC
development of protocols and plans.	Work with Bureau of Arts and Culture to develop protocols and plans for maintaining and rehabilitating cultural sites.	Management Programs and Specific Action Plans	KSG, P	KSDSCA	BAC
By 2016 at least three village sites that are in critical need of care or	Conduct survey to assess village sites and prioritize for rehabilitation.	Research and Monitoring	KSG, P	KSDSCA, Koror Traditional Leaders	BAC
rehabilitation have been identified and a plan for their rehabilitation developed.	Koror State Department of State and Cultural Affairs to work with Bureau of Arts and Culture to develop a rehabilitation plan for each site, and build capacity to implement the plans.	Management Programs and Specific Action Plans	KSG, P	KSDSCA, Koror Traditional Leaders	BAC
	Develop and implement communication outreach on efforts to rehabilitate village sites.	Education and Communication Outreach	KSG, P	KSDSCA	PCS, BAC
By 2015 50% of the traditional <i>cheldebechel</i> of Koror have access to information on and value the	Conduct social survey in 2013 to gauge awareness about the RISL's cultural value (partner with organizations such as Palau Conservation Society to conduct this survey).	Research and Monitoring	KSG, P	KSDSCA	PCS, BAC
importance of the RISL to Koror's cultural heritage.	Work with Bureau of Arts and Culture to collect documented oral traditions within the RISL.	Management Programs and Specific Action Plans	KSG, P	KSDSCA	PCS, BAC, BNM

Objectives	Actions	Implementation Strategy	Responsibility: Koror State Government (KSG) or partner (P)	Lead KS department	Partnering agencies
	Develop awareness materials/education programs for the RISL, including the sharing of oral traditions collected from the RISL.	Education and Communication Outreach	KSG, P	KSDSCA	PCS, BAC, BNM
	Implement outreach activities (radio, TV, community activities etc) in partnership with established programs by partners such as Palau Conservation Society, Palau Visitors Authority, Palau International Coral Reef Center, Belau National Museum.	Education and Communication Outreach	KSG, P	KSDSCA	PCS, PVA, PICRC, BNM
	Incorporate cultural traditional place names and species names into maps, signage and everyday use to revive the traditional bond to places (as opposed to foreign/ English names currently used).	Management Programs and Specific Action Plans	KSG, P	KSDSCA, Koror Traditional Leaders	BAC, BTA
	Work with traditional leaders to document place names and create new names for areas where names may not exist.	Management Programs and Specific Action Plans	KSG, P	KSC, Koror Traditional Leaders	BAC
	Work with key stakeholders to consider a revision of the name of the RISL, to reflect cultural values, and a name that is Palauan.	Management Programs and Specific Action Plans	KSG, P	KSDSCA, Koror Traditional Leaders	BAC, BTA
	Expand on existing youth and school programs to include more activities and information related to the RISL's cultural value.	Education and Communication Outreach	KSG, P	KSDSCA, Koror Traditional Leaders	PCS, PCC, Ministry of Education, BAC
	Conduct social survey in 2015 to assess if people's awareness about the RISL's cultural value has increased.	Research and Monitoring	KSG, P	KSDSCA	PCS
By 2014 Koror State Government has developed a program for	Establish a Koror State registry for all historical relics and sites, and develop a timeline for the registration of key historical sites.	Management Programs and Specific Action Plans	KSG, P	KSDSCA, Office of the Governor, KSL	BAC
protecting and preserving historical relics/ sites in the RISL (i.e. WWII relics), including the	Conduct survey to identify key historical sites and their current state, including the presence of any unexploded ordnance from WWII sites.	Research and Monitoring	KSG, P	KSDSCA, Koror Traditional Leaders	BAC
creation of a State registry, and the development of	Develop a plan to preserve and or/ increase the safety of the RISL's historic sites, including:	Management Programs and Specific Action Plans	KSG, P	KSDSCA, KSDCLE	BAC, BPS and A

Objectives	Actions	Implementation Strategy	Responsibility: Koror State Government (KSG) or partner (P)	Lead KS department	Partnering agencies
protocols and plans.	<ul> <li>Arrange for the removal of unexploded ordnance from WWII sites.</li> </ul>	Management Programs and Specific Action Plans	KSG, P	KSDCLE	National and regional partners, Cleared Ground Demining
	Develop guidelines so that any work done by outside organizations/ Governments is done with prior Koror State approval, and information is reported back.	Regulations and Guidelines	KSG	KSDCLE, KSDSCA, Koror Traditional Leaders	BAC, BNM, BMR, PICRC, CRRF, President of the Republic of Palau
	Co-ordinate with the office of the President of the Republic of Palau to secure the return to Koror State historic era properties that are controlled through the Palau Lagoon Monument Act.	Management Programs and Specific Action Plans	KSG, P	KSDSCA	BAC, President of the Republic of Palau
By 2016, a permanent exhibit depicting RISL and Koror State cultural traditions	Koror State work with Belau National Museum to create the capacity and space to develop a section dedicated to the RISL at the museum.	Management Programs and Specific Action Plans	KSG, P	KSDSCA, KSDCLE	BNM, BAC
cultural traditions and historic era is established at the Belau National Museum.	Koror State Department of State and Cultural Affairs to work with the Belau National Museum and other relevant agencies to gather information, stories and pictures about the cultural traditions and historic era in the RISL, and create exhibits.	Management Programs and Specific Action Plans	KSG, P	KSDSCA, Koror Traditional Leaders	BNM, BAC,
Goal 4: Tourism, R	ecreation, and Economic Enhancemen	t	-	L	
Enhance tourism guidelines and regulations and ensure that tour	Implement tour guide certification program by 2013.	Management Programs and Specific Action Plans	KSG, P	KSDCLE	PCC, Tri-org
operators and tour guides are in compliance with these. ◆By 2015 all tour operators are familiar with and are	Create a staff position within Koror State dedicated to tourism, responsible for the tour guide certification program, the enforcement of regulations and guidelines, liaison with tour operators, and the development of new tourism ventures.	Management Programs and Specific Action Plans	KSG	KSDCLE, Office of the Governor	
implementing tours according to the tour guide certification program.	Review and enhance tourism regulations, guidelines and standards.	Regulations and Guidelines	KSG, P	KSDCLE	Tri-org
	Make it a requirement that all tour guides have adequate English and/or Palauan language skills.	Regulations and Guidelines	KSG, P	KSDCLE, KSL	BTA, Ministry of Education, tour operators
	All tour guides must pass a standard language test as part of the tour guide certification program.	Regulations and Guidelines	KSG, P	KSDCLE	BTA, Ministry of Education, tour operators

ŎŬ∲♥≥♥<Ÿ¤OŸ⊄♪Ÿ∛≍©ĴŦ∅₿Ţ₽≦♥§UG

41

Objectives	Actions	Implementation Strategy	Responsibility: Koror State Government (KSG) or partner (P)	Lead KS department	Partnering agencies
	Establish regulations by 2014 for Ongeim'l Tketau, Jellyfish Lake.	Regulations and Guidelines	KSG, P	KSDCLE	BTA, Ministry of Education
	Conduct survey in 2015 of current tour operators and tour guides to assess awareness and adherence to tourism guidelines	Research and Monitoring	KSG, P	KSDCLE	BTA, , tour operators
	Create enforcement and monitoring programs to ensure that tour operators are in compliance with regulations.	Enforcement and Surveillance	KSG	KSDCLE	
	<ul> <li>Create a fine system for non- compliance to regulations and negative practices.</li> </ul>	Enforcement and Surveillance	KSG	KSDCLE, KSL, KSDT, Legal Counsel	
	Create an incentive program, including an award system, for tour operators to reward good operating practices.	Management Programs and Specific Action Plans	KSG, P	KSDCLE	BTA, COC, PVA
	<ul> <li>Explore feasibility of developing a special 'eco- friendly operator accreditation' to reward environmentally conscious operations, including restaurants that comply with wildlife regulations (with any breach of regulations resulting in loss of accreditation).</li> </ul>	Management Programs and Specific Action Plans	KSG, P	KSDCLE	BTA, COC, PVA Division of Fish and wildlife
	Work with relevant organizations to publicize tourist activity areas and regulations, including user fee information, through brochures, maps, posters, radio, and television.	Education and Communication Outreach	KS, P	KSDCLE	PCS, BTA, TRI- ORG
By 2016 tour operation guidelines and plans to ensure sustainable and low	Develop guidelines and regulations which minimize visitor impacts on tourist sites including:	Regulations and Guidelines	KSG	KSDCLE, KSL, Office of the Governor, KSDPW	
impact tourism have been developed.	<ul> <li>Rotational systems of tourist area use.</li> </ul>	Regulations and Guidelines	KSG, P	KSDCLE, KSL, Office of the Governor	Tri-Org, Tour operators
	<ul> <li>Designate new tourist sites to allow for rotational site use and to reduce the pressure on existing sites.</li> </ul>	Regulations and Guidelines	KSG, P	KSDCLE, KSL, Office of the Governor	Tri-Org, Tour operators
	<ul> <li>Temporary/ seasonal site closure.</li> </ul>	Regulations and Guidelines	KSG, P	KSDCLE, KSL, Office of the Governor	Tri-Org, Tour operators

Objectives	Actions	Implementation Strategy	Responsibility: Koror State Government (KSG) or partner (P)	Lead KS department	Partnering agencies
	<ul> <li>Restrictions on tourist numbers/ tour boat numbers.</li> </ul>	Regulations and Guidelines	KSG, P	KSDCLE, KSL, Office of the Governor	Tri-Org, Tour operators
	Regulate diving and snorkeling activities in the RISL to reduce site congestion, reduce damage to corals and other marine organisms, and increase site safety.	Regulations and Guidelines	KSG, P	KSDCLE, KSL, Office of the Governor	Tri-Org, Tour operators
	<ul> <li>Assign SCUBA certification levels for key dive sites.</li> </ul>	Regulations and Guidelines	KSG, P	KSL, Office of the Governor	BTA, tour operators
	<ul> <li>Establish regulations protecting manta feeding/cleaning zones of high aggregation.</li> </ul>	Regulations and Guidelines		KSL, Office of the Governor, KSDCLE	
	<ul> <li>Control fish feeding activities.</li> </ul>	Regulations and Guidelines	KSG, P	KSL, Office of the Governor	Tour operators, Division of Fish and Wildlife, BMF
	<ul> <li>Limit fish feeding sites.</li> </ul>	Regulations and Guidelines		KSL, Office of the Governor, KSDCLE	
	<ul> <li>Control the amount and type of food given.</li> </ul>	Regulations and Guidelines		KSL, Office of the Governor, KSDCLE	
	Develop regulations regarding visitor behavior at cultural and historical sites.	Regulations and Guidelines	KSG, P	KSL, Office of the Governor	Tri-Org, Tour operators
	Partner with relevant agencies to conduct environmental surveys/ research to assess:	Research and Monitoring	KSG, P	KSDCLE	PICRC, CRRF
	<ul> <li>Environmental impacts of tourism in the RISL.</li> </ul>	Research and Monitoring	KSG, P	KSDCLE	PICRC, CRRF
	<ul> <li>Conduct regular monitoring of key dive sites to assess long- term impacts from divers and snorkelers.</li> <li>Conduct research into tourist use and impacts of tourists at Jellyfish Lake.</li> </ul>	Research and Monitoring	KSG, P	KSDCLE	PICRC, CRRF
	<ul> <li>Support research to determine the impacts of diver disturbance on fish spawning activities.</li> </ul>	Research and Monitoring	KSG, P	KSDCLE	PICRC, CRRF
	<ul> <li>Carrying capacity of sites.</li> </ul>	Research and Monitoring	KSG, P	KSDCLE	PICRC, CRRF
	<ul> <li>Seasonal vulnerability of important species within sites.</li> </ul>	Research and Monitoring	KSG, P	KSDCLE	PICRC, CRRF

Objectives	Actions	Implementation Strategy	Responsibility: Koror State Government (KSG) or partner (P)	Lead KS department	Partnering agencies
	Continue socio-economic surveys of tourism use in the RISL.	Research and Monitoring	KSG, P	KSDCLE	PICRC
	Create and enforce guidelines for future development/construction of tourist facilities, including energy use and supply.	Regulations and Guidelines	KSG, P	KSDCLE, KSDPW Office of the Governor	BAC, EQPB
	Ensure newly developed tourist sites are multi-purpose, to limit the number of new sites needed, thereby limiting the impact of development in the RISL.	Regulations and Guidelines	KSG, P	KSDCLE, KSDPW	BTA
	<ul> <li>E.g. Develop new cultural sites in conjunction with new bird- watching tourism.</li> </ul>	Regulations and Guidelines	KSG, P	KSDSCA, KSDPW, KSDCLE	BAC, BNM
	Work with relevant agencies to develop educational and awareness material for tourists and locals explaining the environmental and cultural significance of the RISL and how they can help protect it.	Education and Communication Outreach	KSG, P	KSDCLE	PCS, PVA, BAC, BTA
	Develop a litter awareness campaign to encourage all visitors to the RISL to reduce the amount of trash they produce and take all trash with them when they leave, including food scraps and cigarette butts.	Education and Communication Outreach	KSG, P	KSDCLE	PCS, PVA, BTA, Tour operators
Strengthen and enhance the cultural aspect of Koror State's RISL	Identify cultural sites to be tourist attractions.	Management Programs and Specific Action Plans	Р	KSDSCA, KSDPW, KSDCLE	BAC, BTA
<ul> <li>visitor experience.</li> <li>By 2015 the cultural heritage of at least three</li> </ul>	Build infrastructure to support visitors.	Management Programs and Specific Action Plans	KSG	KSDPW	
tourism sites have been identified and developed as	Koror State Department of State and Cultural Affairs to develop cultural heritage tourism guidelines and training.	Regulations and Guidelines	KSG, P	KSDSCA	BAC, BTA, BNN
<ul><li>part of the RISL visitor</li><li>experience.</li><li>By 2015 cultural</li></ul>	Koror State Department of State and Cultural Affairs to develop cultural site maintenance plan.	Management Programs and Specific Action Plans	KSG, P	KSDSCA, KSDPW	BAC
heritage training for tour guides has been developed and incorporated into the tour guide certification	<ul> <li>Locate visitor arrival points and facilities away from the immediate environs of cultural sites to minimize site degradation from trash dumping, foot traffic and the construction and maintenance of tourist structures.</li> </ul>	Management Programs and Specific Action Plans	KSG, P	KSDSCA, KSDPW	BAC, BTA

Objectives	Actions	Implementation Strategy	Responsibility: Koror State Government (KSG) or partner (P)	department	Partnering agencies
program. ◆By 2016 at least 25% of tour operators in the RISL have	Develop interpretive and other signage in the Palauan and English languages to educate and inform visitors about the site and appropriate behavior within the site.	Education and Communication Outreach	KSG, P	KSDSCA	PCS, BTA, BNM, PVA
integrated traditional cultural resource	Promote the importance and value of cultural heritage tours to operators.	Education and Communication Outreach	KSG	KSDCLE, KSDSCA	Tri-Org
tours into their tour programs.	<ul> <li>Conduct FAM tours for operators.</li> </ul>	Education and Communication Outreach	KSG	KSDCLE, KSDSCA	
	Work with Palau Visitors Authority, Belau Tourism Association and others to promote cultural heritage tours to visitors.	Education and Communication Outreach	KSG, P	KSDSCA	Tri-Org
	Conduct survey in 2016 to assess the number of tour operators which have integrated traditional cultural resource tours into their programs, and their adherence to tour guide training recommendations.	Research and Monitoring	KSG, P	KSDSCA	Tri-Org
	Identify historical sites/features to be tourist attractions.	Management Programs and Specific Action Plans	KSG, P	KSDSCA, KSDPW	BAC
<ul> <li>visitor experience.</li> <li>*By 2015, guidelines and training for tour operators have been developed concerning historical sites, and incorporated into tour guide training.</li> </ul>	Develop historical tourism guidelines and training, and incorporate into tour guide training.	Regulations and Guidelines	KSG, P	KSDSCA	BAC, Tri-Org
Strengthen and enhance the natural aspect of the RISL visitor experience.	Work with Belau National Museum and Palau Visitors Authority to develop bird-watching tourism in the RISL, including:	Management Programs and Specific Action Plans	KSG, P	KSDCLE, KSDPW	BNM, Tri-Org
By 2016 new nature-based tourism ventures are under	Tours in the RISL dedicated to bird-watching.	Management Programs and Specific Action Plans	KSG, P	KSDCLE, KSDPW	BNM, Tri-Org
development, particularly regarding the	<ul> <li>Tour operating guidelines and training specific to bird- watching.</li> </ul>	Regulations and Guidelines	KSG, P	KSDCLE, KSDPW	BNM, Tri-Org
opportunity to build a bird- watching tourist market.	<ul> <li>An assessment of suitable sites for bird-watching.</li> </ul>	Management Programs and Specific Action Plans	KSG, P	KSDCLE, KSDPW	BNM, Tri-Org

Objectives	Actions	Implementation Strategy	Responsibility: Koror State Government (KSG) or partner (P)	Lead KS department	Partnering agencies
	Creation of new pathways, infrastructure, information signs, and species checklists for bird-watching sites.	Management Programs and Specific Action Plans	KSG, P	KSDCLE, KSDPW	BNM, Tri-Org
	<ul> <li>Co-ordinate with Palau</li> <li>Visitors Authority to create</li> <li>tourist information dedicated to</li> <li>bird-watching.</li> </ul>	Education and Communication Outreach	KSG, P	KSDCLE, KSDPW	BNM, Tri-Org
Maintain local resident access to the RISL and enhance the local	Identify new areas which could be developed as local recreational sites.	Management Programs and Specific Action Plans	KSG	KSDCLE, KSDPW	
Palauan visitor experience/ recreational use. ◆By 2016 facilities at key	Assess the accessibility and quality of facilities at local only sites, and develop a plan to construct and/or improve site facilities where necessary.	Management Programs and Specific Action Plans	KSG	KSDCLE, KSDPW	
local only sites have been constructed and/ or improved.	Develop BMPs for local site use including:	Regulations and Guidelines	KSG, P	KSDCLE, KSDPW, KSPLA, KSL	EQPB, Division of Environmental Health
<ul> <li>By 2016</li> <li>develop best</li> <li>management</li> <li>practices</li> </ul>	<ul> <li>Waste disposal.</li> </ul>	Regulations and Guidelines	KSG, P	KSDCLE, KSDPW, KSPLA, KSL	EQPB, Division or Environmental Health
(BMPs) for local site use.	<ul> <li>Facilities use.</li> </ul>	Regulations and Guidelines	KSG, P	KSDCLE, KSDPW, KSPLA, KSL	EQPB, Division of Environmental Health
	Regulations on what can be brought in and out (i.e. no plants and animals to be brought in).	Regulations and Guidelines	KSG, P	KSDCLE, KSDPW, KSPLA, KSL	EQPB, Division of Environmental Health
	<ul> <li>Interactions with wildlife.</li> </ul>	Regulations and Guidelines	KSG, P	KSDCLE, KSDPW, KSPLA, KSL	EQPB, Division of Environmental Health
	<ul> <li>Anchoring and mooring of boats.</li> </ul>	Regulations and Guidelines	KSG, P	KSDCLE, KSDPW, KSPLA, KSL	EQPB, Division of Environmental Health
	Community maintenance and renovations, including the development of an "Adopt a beach" program.	Regulations and Guidelines	KSG, P	KSDCLE, KSDPW, KSPLA, KSL	EQPB, Division of Environmental Health
	Develop an education and outreach program to increase awareness about BMPs for local recreational use of the RISL and the importance of respectful site use.	Education and Communication Outreach	KSG	KSDCLE	

Objectives	Actions	Implementation Strategy	Responsibility: Koror State Government (KSG) or partner (P)	Lead KS department	Partnering agencies
By 2016, develop and enhance regulations and monitoring to	Review and strengthen regulations to strictly control any future development in the RISL.	Regulations and Guidelines	KSG	KSDCLE, KSL, Office of the Governor	
ensure that development in the RISL is strictly controlled, while allowing necessary	Officially designate a Special Management Zone (SMZ) within the RISL which includes the sand mining operation site, aquaculture sites, and Dolphins Pacific.	Regulations and Guidelines	KSG, P	KSDCLE, KSL, Office of the Governor	EQPB
infrastructure to support better management of the area.	<ul> <li>Regulate and control development within the Special Management Zone.</li> </ul>	Regulations and Guidelines	KSG	KSDCLE, KSL, Office of the Governor	
	Work with Environmental Quality Protection Board to establish strict controls and no- expansion limits for the current sand mining operation within the SMZ.	Regulations and Guidelines	KSG, P	KSDCLE, KSL, Office of the Governor	EQPB
	<ul> <li>Establish a minimum water quality standard for the SMZ.</li> </ul>	Regulations and Guidelines	KSG, P	KSDCLE	EQPB
	<ul> <li>Establish measures to mitigate the impacts of activities that violate the minimum water quality standards, including fines.</li> </ul>	Regulations and Guidelines	KSG, P	KSDCLE	EQPB
	For all areas in the RISL outside of the SMZ development will be strictly controlled and limited to the construction of low-impact facilities.	Regulations and Guidelines	KSG	KSDCLE, KSPLA	
	Work with the Department of Public Works to create guidelines for construction and building of small scale facilities in the RISL.	Regulations and Guidelines	KSG, P	KSDCLE, KSDPW	
By 2016 develop/enhance regulations and monitoring for development in and around Koror to minimize degradation and pollution impacts in the RISL.	Create a Koror State reporting system and review process for all proposed development activities in Koror State.	Regulations and Guidelines	KSG	KSDCLE, KSPLA, KSDPW, KSDSCA, KPC, KSDT	
	Work with relevant departments to ensure that development in Koror is in adherence with regulations and the Environmental Impact Assessment (EIA) process.	Regulations and Guidelines	KSG, P	KSDCLE, KSPLA , KPC	EQPB
	Partner with relevant agencies to conduct research/monitoring into the impacts of the Malakal sewage outfall on the marine environment.	Research and Monitoring	Р		EQPB, Division Environmental Health

Objectives	Actions	Implementation Strategy	Responsibility: Koror State Government (KSG) or partner (P)	Lead KS department	Partnering agencies
	Partner with relevant agencies to conduct more detailed monitoring/research to determine the impacts of the M-dock rubbish dump on the surrounding ecosystem (plants and animals).	Research and Monitoring	Р		EQPB, Water Sewer Corporation
By 2016 regulations and guidelines have been developed to	Establish regulations for vessels entering and mooring/anchoring in Koror State waters.	Regulations and Guidelines	KSG, P	KSDCLE	Division of Transportation and Communication, EQPB
ensure boating safety and minimize the impact of boating activities in RISL	Create partnerships with relevant agencies to manage visitor boat numbers/traffic and improve existing regulations for motorboat registration.	Regulations and Guidelines	KSG, P	KSDCLE	Division of Immigration, Division of Transportation and communication
waters, including the mooring/anchoring of vessels.	<ul> <li>By 2015 conduct a socio- economic assessment on waste disposal for resident and visitor vessels.</li> </ul>	Research and Monitoring	KSG	KSDCLE	Division of Environmental Health, Division of Transportation and communication
	<ul> <li>Create waste disposal regulations and fees.</li> </ul>	Regulations and Guidelines	KSG	KSDCLE, KSDPW, KSPLA,	Water sewer corporation, EQPE
	Establish and promote regulations for anchoring to reduce the loss and degradation of coral reefs.	Regulations and Guidelines	KSG	KSDCLE, KSL	
	Develop a formal procedure and task force (including Palau International Coral Reef Center, Environmental Quality Protection Board, Attorney General, Coral Reef Research Foundation, States) to deal with ship groundings within the State (including legislation if necessary).	Regulations and Guidelines	KSG	KSDCLE, KSL	EQPB, PICRC, AG, CRRF
	Develop a formal procedure to deal with oil spills within the State.	Regulations and Guidelines	KSG	KSDCLE, KSL, Office of the Governor	
	Establish standard search and rescue/ recovery procedures within the State.	Regulations and Guidelines	KSG, P	KSDCLE	MINISTRY OF JUSTICE, Tri-Org Ministry of Health, tour operators, NEMO
	Work with the National Government to develop a State boat operator's license.	Regulations and Guidelines	KSG, P	KSDCLE	Ministry of Justice Division of Marine Law Enforcement and BPS



Objectives	Actions	Implementation	<b>Responsibility:</b>	Lead KS	Partnering
·		Strategy	Koror State Government (KSG) or partner (P)	department	agencies
	Work with Division of Transportation, Marine Law and other National Government agencies to define boat channels and/ or implement speed restrictions in areas that have high boat activity, diving/snorkeling activities occur, are ecologically significant or sensitive.	Regulations and Guidelines	KSG, P	KSDCLE	Division of Transportation and Communication, Division of Marine Law Enforcement
	Develop and implement comprehensive water safety regulations for Koror State, to increase the safety and quality of all water activities and tours in the RISL.	Regulations and Guidelines	KSG	KSDCLE	
	Identify partners to help with the removal of abandoned vessels.	Management Programs and Specific Action Plans	KSG, P	KSDCLE	Ministry of State, US Navy
Goal 5: Koror State	e Government Institutional Capacity D	evelopment			
By 2016, regulatory and legislative frameworks for management in the	Review and update the effectiveness of current regulations relating to management in the RISL, including but not limited to:	Regulations and Guidelines	KSG	KSL, Office of the Governor, KSDCLE, KSDSCA	
RISL have been reviewed and, where appropriate, improved.	<ul> <li>Fishing license.</li> </ul>	Regulations and Guidelines	KSG	KSDCLE, Office of the Governor, KSL, KSDT	
	<ul> <li>Rock Islands Conservation Act.</li> </ul>	Regulations and Guidelines	KSG	KSDCLE, Office of the Governor, KSL	
	Amend Koror State Public Law No. K6-121-2001 regarding the monetary value of damage to coral reef ecosystems located in Koror State's Waters, to include the use of settlement funds to cover legal costs and site restoration efforts (if required), and develop regulations to enforce the act.	Regulations and Guidelines	KSG	KSDCLE, KSL, Office of the Governor	
	<ul> <li>Amend boating regulations and licensing.</li> </ul>	Regulations and Guidelines	KSG	KSDCLE, KSL, Office of the Governor	
	<ul> <li>Municipal ordnance 49/69.</li> </ul>	Regulations and Guidelines	KSG	KSDCLE	
	<ul> <li>Amend the curfew law.</li> </ul>	Regulations and Guidelines	KSG	KSDCLE, KSL	

Objectives	Actions	Implementation Strategy	Responsibility: Koror State Government (KSG) or partner (P)	Lead KS department	Partnering agencies
	<ul> <li>Amend the air rifle regulations.</li> </ul>	Regulations and Guidelines	KSG	KSDCLE, KSL	
	Amend photo permit legislation.	Regulations and Guidelines	KSG	KSDCLE, KSL	
	Identify gaps/weakness in current regulations and work to create new legislation and regulations, including but not limited to:	Regulations and Guidelines	KSG	KSDCLE	
	<ul> <li>Create a mandate requiring that all research in the RISL is reported to a centralized database within Koror State Government, and recommendations are provided to help inform management</li> </ul>	Regulations and Guidelines	KSG	KSDCLE	
	<ul> <li>Create procedural guidelines for dealing with emergency situations.</li> </ul>	Regulations and Guidelines	KSG	KSDCLE	
	Create regulations that state that all commercial activities carried out in the RISL must be permitted by Koror State.	Regulations and Guidelines			
	Identify where there are exemptions to the regulations, and ensure that there are strict guidelines where this applies. For example:	Regulations and Guidelines	KSG	KSDCLE	
	Ensure that all harvesting of timber in the RISL in cases exempted from the ban (i.e. for cultural purposes) are approved by Koror State Government and follow established guidelines.	Regulations and Guidelines	KSG	KSDCLE, KSPLA	
By 2016 the capacity of Koror State Government to effectively carry out enforcement and surveillance activities in the	Review the effectiveness of enforcement and surveillance activities. Maintain all effective enforcement activities, and where regulations are not being adhered to, assess strategies to improve enforcement.	Enforcement and Surveillance	KSG	KSDCLE	
RISL has been enhanced.	<ul> <li>Full implementation of Ngemelis Outpost and replication at other sites</li> </ul>	Enforcement and Surveillance	KSG, P	KSDCLE	Seabees
	<ul> <li>Establish a database for boat registration/visiting vessels, citations, aquaculture, and research permits.</li> </ul>	Enforcement and Surveillance	KSG, P	KSDCLE	Ministry of Immigration, Ministry of Justic
	<ul> <li>Establish a secure VHF channel.</li> </ul>	Enforcement and Surveillance	KSG	KSDCLE, KSPLA	Division of Transportation an Communication



Objectives	Actions	Implementation	<b>Responsibility:</b>	Lead KS	Partnering
		Strategy	Koror State Government (KSG) or partner (P)	department	agencies
	<ul> <li>Work with other states which share boundaries with Koror State to develop regulations to protect important cross- border areas, such as the German Channel, by coordinating and supporting enforcement of regulations in Koror and neighboring state waters.</li> </ul>	Enforcement and Surveillance	KSG, P	KSDCLE, Office of the Governor, KSL	Peleliu State Government, Aimeliik State Government, Airai State Government
	Improve the capacity of Koror State Conservation and Law Enforcement to carry out enforcement and surveillance activities.	Enforcement and Surveillance	KSG	KSDCLE	
	<ul> <li>Review and improve the training of State Rangers.</li> <li>Ensure adequate staffing and</li> </ul>	Enforcement and Surveillance Enforcement and	KSG KSG	KSDCLE KSDCLE	
	technical support.	Surveillance			
	<ul> <li>Ensure adequate capacity so that other commitments, such as monitoring community events, do not interfere with operational capabilities within the RISL.</li> </ul>	Enforcement and Surveillance	KSG	KSDCLE	
	<ul> <li>Deputize select Rangers to enhance enforcement authorities where needed.</li> </ul>	Enforcement and Surveillance	KSG, P	KSDCLE	Ministry of Justice
	<ul> <li>Establish Standard Operating Procedures (SOPs).</li> </ul>	Enforcement and Surveillance	KSG	KSDCLE	
	<ul> <li>Establish a department-wide staff ranking system.</li> </ul>	Enforcement and Surveillance	KSG	KSDCLE	
	<ul> <li>Ensure necessary equipment (such as GPS, cameras, SCUBA gear) are acquired, and expand facilities.</li> </ul>	Enforcement and Surveillance	KSG	KSDCLE	
	Develop procedures for permitting processes and exemptions (e.g. visitor permits, filming permits).	Enforcement and Surveillance	KSG	KSDCLE, KSF	
By 2016, Koror State Government has worked to strengthen	Identify organizations which will be implementing specific activities, and engage them to carry out required tasks.	Education and Communication Outreach	KSG	KSDCLE	
relationships and communication with organizations involved in the	<ul> <li>Establish Memorandum of Agreements (MOAs) with organizations involved in the implementation of activities.</li> </ul>	Education and Communication Outreach	KSG	KSDCLE	
implementation of activities, and with key stakeholders/ resource users.	Strengthen the partnership with key organizations which will be instrumental in the long-term management of the RISL.	Education and Communication Outreach	KSG	KSDCLE	

Objectives	Actions	Implementation Strategy	Responsibility: Koror State Government (KSG) or partner (P)	Lead KS department	Partnering agencies
	Work with key organizations to ensure they have sufficient capacity to carry out tasks by the dates required.	Education and Communication Outreach	KSG	KSDCLE	
	Develop protocols for issues which are cross-jurisdictional and involve several agencies or levels of Government.	Regulations and Guidelines	KSG, P	KSDCLE, Office of the Governor	National Ministries
	Strengthen communication between internal and external key partners, including the sharing of key information/data.	Education and Communication Outreach	KSG	KSDCLE	
	Develop and maintain a database for all information relevant to the RISL.	Education and Communication Outreach	KSG, P	KSDCLE	PALARIS, PICRC, BNM, BMR, Bureau of Agriculture
	Create a website dedicated to the RISL to allow for the effective sharing of information, including visitor information, reports, regulations and zones, maps, links to partners, and ongoing projects.	Education and Communication Outreach	KSG, P	KSCDCLE	BNM
	Strengthen the relationship with tour operators, including:	Education and Communication Outreach	KSG, P	KSDCLE	Tri-Org
	<ul> <li>Continue to strengthen communication and cooperation between Koror State and tour- operators through regular meetings, and liaison with tourism related agencies/bodies.</li> </ul>	Education and Communication Outreach	KSG, P	KSDCLE	Tri-Org
	Work with tour-operators to develop a coral reef monitoring program to assess diver and snorkeler impacts on key dive and snorkel sites, increase environmental awareness, and strengthen relationships between the government and tourism industry.	Research and Monitoring	KSG, P	KSDCLE	Tri-Org
	Strengthen the relationship with fisheries co-operatives and fishermen associations.	Education and Communication Outreach	KSG, P	KSDCLE	BMR, fisheries co operatives/ associations, fish markets
	Identify key stakeholders/ resource users for the RISL, and work to include them in the management process.	Education and Communication Outreach	KSG	KSDCLE	
	By 2013 conduct socio- economic surveys to identify key resource users and stakeholders.	Research and Monitoring	KSG	KSDCLE	

Objectives	Actions	Implementation Strategy	Responsibility: Koror State Government (KSG) or partner (P)	department	Partnering agencies
	<ul> <li>By 2014 involve identified stakeholders in the 2 year review process/ community consultation.</li> </ul>	Education and Communication Outreach	KSG	KSDCLE	
By 2016 establish links with other management programs at a national, regional and international level to better	By 2013 designate <i>Ngerumekaol</i> Protected Area and <i>Ngerukewid</i> Islands Wildlife Preserve to become part of the Protected Areas Network (PAN), and consider designating other sites to PAN.	Management Programs and Specific Action Plans	KSG, P	KSDCLE, Office of the Governor, KSL	PAN Coordinator PANF
manage the RISL.	By 2013 develop the administrative capacity to meet requirements as a United Nations Educational, Scientific, and Cultural Organization (UNESCO) World Heritage Site, including reporting.	Management Programs and Specific Action Plans	KSG, P	KSDCLE	PICRC, BMR, BAC, MNRET
	<ul> <li>Coordinate with Palau International Coral Reef Center, Belau National Museum and other organizations for monitoring and reporting required by UNESCO and the World Heritage Committee and its relevant advisory bodies.</li> </ul>	Management Programs and Specific Action Plans	KSG, P	KSDCLE	PICRC, BNM, BAC
	Establish a UNESCO World Heritage site visitor information kiosk and displays, integrated as part of existing visitor centers (Belau National Museum, Palau International Coral Reef Center).	Education and Communication Outreach	KSG, P	KSDCLE	PICRC, BNM, BTA, PVA
	Investigate the feasibility of linking the RISL to other regional and international conservation programs.	Management Programs and Specific Action Plans	KSG	KSDCLE	



# **Timeline of Implementation**

The timeline of implementation outlines the expected dates for implementation and completion for all activities under this Management Plan, and is designed to help managers keep to a realistic schedule (see Table 7). Managers will use this timeline to develop yearly work plans to co-ordinate activities for each of the five years of this Management Plan.

Timeline of Implement	ntation of Activities.					
Objective	Action	Year	of Impl	ementat	ion	
<b></b>		2012	2013	2014	2015	2016
Goal 1: Biodiversity/N	Natural System Health Enhancement					
By 2015 surveys of	Conduct survey of valuable food fish species, including fish					
valuable food fish in	habitats.					
the RISL are	✤Focus on highlighting critical, high diversity and degraded					
conducted.	habitats.					
	✤Focus on fish spawning aggregations.					
	Work with Bureau of Marine Resources and fishermen's					
	associations to identify traditionally known important habitats.					
By 2016 management	Develop specific action plans for habitats showing degradation or					
in the RISL is	poor health.					
informed by data,	Develop specific action plans for identified critical habitat,					
such as the findings	including fish spawning aggregation sites.					
and recommendations	Continue monitoring of species health and abundance at Marine					
of the fish surveys	Protected Area monitoring sites to assess the effectiveness of					
and monitoring of	protected areas.					
existing Marine						
Protected Areas						
(MPAs).						
By 2016 biological	By 2015 create a database of all relevant scientific knowledge					
baseline data within	about the RISL to identify critical knowledge gaps and use existing					
the RISL has been	data to inform policy.					
developed, focusing	Conduct turtle nesting and population surveys.					
on key terrestrial and	Conduct dugong habitat survey.					
marine species.	Conduct survey of sea cucumber populations.					
	Conduct bird diversity survey in the RISL.	_				
	✤Emphasis on megapodes.					
	Conduct vegetation survey in the RISL.	_				
	✤Focus on rare and/or endemic species.					
	Conduct ant diversity survey in the RISL.					
	Continue monitoring and surveys of marine lakes, including					
	monitoring of invasive species, pollution and weather.					
By 2015 the	Establish a "wildlife preserve" at <i>Kmekumer</i> Islands for the					
effectiveness of	protection of Hawksbill nesting beaches, nesting turtles and eggs.					
protected areas in the	Establish a protected area for known spawning site for <i>kemedukl</i>					
RISL has been	(humphead parrot fish).					
strengthened, by	Implement a public awareness campaign to promote the importance					
creating new Conservation Areas,	and benefits of protected areas for the community, to ensure greater					
	compliance and effectiveness of these conservation areas.					
and promoting the importance of						
protected areas to the						
community.						
By 2016 strategies	Continue and expand research on key stresses/ threats from climate					
have been developed	change.					
to enhance the	Conduct research into the resilience of ecosystems to climatic					
resilience of	stressors.					
		1				

54

#### Table 7. Timeline of Implementation of Activities.



Objective	Acuon					2016
ecosystems in the	Conduct research to assess current non-climatic stresses and threats	2012	2013	2014	2015	2016
RISL to climate	to ecosystems, and conduct vulnerability assessments.					
change.	Create action plans to reduce identified non-climatic stresses, to					
enunge.	enhance ecosystem resilience.					
	Identify best management practices (BMPs) for dealing with					
	shoreline erosion in other similar ecosystems, and investigate the					
	feasibility of implementing action plans based on these BMPs.					
	Continue support of the long-term program to monitor shoreline					
	erosion.					
By 2016 strategies	Develop and begin implementation of a comprehensive and					
and plans have been	practical biosecurity (prevention and rapid response) plan for the					
developed and	RISL.					
implemented to	Conduct survey of major invasive terrestrial species to assess					
prevent the	priority problems.					
establishment of new	Assess and regularly monitor the distribution and area covered by					
terrestrial or marine	invasive plant species on the Rock Islands.					
invasive species, and	Develop opportunistic monitoring and response plan for identified					
reduce the	marine invasives.					
distribution and area	Develop and implement programs to manage/control priority					
covered by existing	invasive species in the RISL, including reporting systems and					
invasive species in the RISL.	response strategies.					
the KISL.	Continue efforts to control the populations of Crown of Thorns					
	Starfish within the RISL.					
	Train the rangers and beach boys to identify and remove invasive					
	terrestrial plant species, particularly from tourist areas and areas					
	around picnic huts.					
	Continue rat control programs in the RISL to reduce rat populations.					
	Remove invasive plant species from the RISL and regularly re-visit					
	areas to monitor for and remove new growth.					
	Develop outreach and education programs to increase awareness of					
	all regulations relating to plants and animals in the RISL.					
Goal 2: Subsistence a	nd Commercial Fisheries Improvement		1			
Ensure fisheries	Develop/enhance regulations for subsistence, customary and					
are sustainable by	commercial harvesting of fish and invertebrates in the appropriate					
decreasing overall	zones.					
fishing pressure in the	Develop harvesting restrictions for giant clams (e.g.					
RISL.	through size and bag limits, moratorium on some species).					
✤ By 2016 Koror						
State Government	Develop State regulations for fishing gear and practices					
has developed the	(e.g. net types) to address gaps in National regulations.					
institutional	Develop fishing regulations for tourists, with a permit for					
capacity to	catch and release, and a separate permit allowing a limited					
manage and	catch to be kept.					
regulate fisheries.	Develop a Fisheries Impact Assessment (FIA) procedure for Koror					
subsistence and	State.					
commercial	Create fisheries zones in the RISL.					
fishing and other	<ul> <li>Designate invertebrate no-harvesting zones in the RISL.</li> <li>Designate a tourist? fishing zone to limit the impacts by</li> </ul>					
extractive	<ul> <li>Designate a tourists' fishing zone to limit the impacts by violate</li> </ul>					
activities in the	visitors.					
RISL are guided						
by zones and						
associated						
regulations.						

55

-50

	entation of Activities.					
Objective	Action		of Impl			
		2012	2013	2014	2015	201
	<ul> <li>Create clear no-take zones informed by the findings of fish</li> </ul>					
	surveys and other information on critical/breeding habitat.					
	Create guidelines for fishing tournaments, including exemptions to					
	the usual zones.					
	Strengthen the regulations on commercial fishing within the reef,					
	including the ban on foreign-owned fishing businesses and joint-					
	commercial fishing ventures with foreign fishermen.					
	Publicize harvesting regulations and conservation areas, including					
	through the internet, brochures, posters, maps, newspaper, radio,					
	television, and presentations and signs on docks or other public					
	places.					
	Develop and implement targeted awareness and education					
	programs for resource users (including tourists) to increase their					
	knowledge and understanding of the importance of fish resources					
	and the reasons for regulations and restrictions, particularly					
Dry 2016 hant	focusing on the benefits of no-take zones to fisheries.					
By 2016 best	Partner with relevant agencies to undertake research into					
management	sustainable harvest levels, focusing on:					
practices for key	<ul> <li>Catch Per Unit Effort (CPUE) over time.</li> <li>Since and always a first accordance of first accordance.</li> </ul>					
species are	Size and abundance of fish populations.					
developed, including						
	programs for key species such as rabbit-fish, trochus and/or					
ustainable harvest ates and reseeding rograms.	grouper.					
programs.	Create a reseeding program for giant clams.					
	Create guidelines for captive breeding programs supplying					
Dr. 2016 agus sulture	reseeding stock, to prevent negative genetic impacts. Legislature passes law to adopt aquaculture zone/s in the RISL to					
By 2016 aquaculture within the RISL is in						
accordance with	Assess the number and status of existing aquaculture sites.					
Koror State						
Government	Develop aquaculture regulations for Koror State. ♦ By 2016 regulations have been developed which cap the					
aquaculture zones						
and regulations.	number of aquaculture sites and enterprises within the RISL.					
and regulations.						
	<ul> <li>Regulate the species which can be cultured.</li> </ul>					
	<ul> <li>Ensure aquaculture projects are in accordance with state regulations.</li> </ul>					
	Develop water quality standards.					
	<ul> <li>Develop water quality standards.</li> <li>Make it a requirement for all new aquaculture projects to</li> </ul>					
	undergo an FIA before approval.					
	Work with the Environmental Quality Protection Board to ensure					
	consistent water quality monitoring of the aquaculture sites.					
	Create guidelines that require aquaculture enterprises to be self-					
	regulating industries.					
Cool 2. Caltanal			I			
	d Historical Preservation	1			1	1
By 2014 Koror State Government has						
	and establish a timeline for the inclusion of cultural sites/features in					
developed a program						
for protecting and	Establish a timeline for the inclusion of the remaining unregistered					
rehabilitating cultura						<u> </u>
sites and features in	Work with Bureau of Arts and Culture to develop protocols and					
the RISL, including	plans for maintaining and rehabilitating cultural sites.					
the creation of a Stat						
registry, and the						
development of						
protocols and plans.						

Objective	ntation of Activities. Action	Year of Implementation				
o »Joom ( o		2012	2013	2014	2015	201
By 2016 at least three	Conduct survey to assess village sites and prioritize for					
village sites that are	rehabilitation.					
in critical need of	Koror State Department of State and Cultural Affairs to work with					
care or rehabilitation	Bureau of Arts and Culture to develop a rehabilitation plan for each					
have been identified	site, and build capacity to implement the plans.					
and a plan for their	Develop and implement communication outreach on efforts to					
rehabilitation	rehabilitate village sites.					
developed.						
By 2015 50% of the	Conduct social survey in 2013 to gauge awareness about the					
traditional	RISL's cultural value (partner with organizations such as Palau					
<i>cheldebechel</i> of	Conservation Society to conduct this survey).					
Koror have access to	Work with Bureau of Arts and Culture to collect documented oral					
information on and	traditions within the RISL.					
value the importance	Develop awareness materials/education programs for the RISL,					
of the RISL to	including the sharing of oral traditions collected from the RISL.					
Koror's cultural	Implement outreach activities (radio, TV, community activities etc)					
heritage.	in partnership with established programs by partners such as Palau					
	Conservation Society, Palau Visitors Authority, Palau International					
	Coral Reef Center, Belau National Museum.					
	Incorporate cultural traditional place names and species names into					
	maps, signage and everyday use to revive the traditional bond to					
	places (as opposed to foreign/ English names currently used).					
	Work with traditional leaders to document place names and					
	create new names for areas where names may not exist.					
	Work with key stakeholders to consider a revision of the					
	name of the RISL, to reflect cultural values, and a name that					
	is Palauan.					
	Expand on existing youth and school programs to include more					
	activities and information related to the RISL's cultural value.					
	Conduct social survey in 2015 to assess if people's awareness					
	about the RISL's cultural value has increased.					
By 2014 Koror State	Establish a Koror State registry for all historical relics and sites,					
Government has	and develop a timeline for the registration of key historical sites.					
developed a program	Conduct survey to identify key historical sites and their current					
for protecting and	state, including the presence of any unexploded ordnance from					
preserving historical	WWII sites.					
relics/sites in the	Develop a plan to preserve and or/ increase the safety of the RISL's					
RISL (i.e. WWII	historic sites, including:					
relics), including the	Arrange for the removal of unexploded ordnance from					
creation of a State	WWII sites.					
registry, and the	◆Develop guidelines so that any work done by outside					
development of	organizations/ Governments is done with prior Koror State					
protocols and plans.	approval, and information is reported back.					
	Co-ordinate with the office of the President of the Republic of					
	Palau to secure the return to Koror State historic era properties that					
	are controlled through the Palau Lagoon Monument Act.					
By 2016, a	Koror State work with Belau National Museum to create the					
permanent exhibit	capacity and space to develop a section dedicated to the RISL at the					
depicting RISL and	museum.					
Koror State cultural	Koror State Department of State and Cultural Affairs to work with					
traditions and historic	the Belau National Museum and other relevant agencies to gather					
era is established at	information, stories and pictures about the cultural traditions and					
the Belau National	historic era in the RISL, and create exhibits.					
Museum.	mount of a in the Mol, and treate computs.					

Objective	ation of Activities. Action	Voor	of Impl	montat	tion	
Objective	Action	2012	of Impl 2013	2014	2015	2016
Goal 4: Tourism Recr	eation, and Economic Enhancement	2012	2013	2014	2013	2010
<ul> <li>Enhance tourism</li> </ul>	Implement tour guide certification program by 2013.		1	[	[	
6	Create a staff position within Koror State dedicated to tourism, responsible for the tour guide certification program, the					
	enforcement of regulations and guidelines, liaison with tour					
	operators, and the development of new tourism ventures.					
	Review and enhance tourism regulations, guidelines and					
	standards.					
	♦ Make it a requirement that all tour guides have adequate					
familiar with and	English and/or Palauan language skills.					
are implementing	<ul> <li>All tour guides must pass a standard language test as part</li> </ul>					
	of the tour guide certification program.					
	<ul> <li>♦ Establish regulations by 2014 for Ongeim'l Tketau,</li> </ul>					
guidelines and regulations and ensure hat tour operators and our guides are in compliance with these.	Jellyfish Lake.					
program.	Conduct survey in 2015 of current tour operators and tour guides					
	to assess awareness and adherence to tourism guidelines					
	Create enforcement and monitoring programs to ensure that tour					
	operators are in compliance with regulations.					
	Create a fine system for non-compliance to regulations					
	and negative practices.					
	Create an incentive program, including an award system, for tour					
	operators to reward good operating practices.					
	Explore feasibility of developing a special 'eco-friendly					
	operator accreditation' to reward environmentally					
	conscious operations, including restaurants that comply					
	with wildlife regulations (with any breach of regulations					
	resulting in loss of accreditation).					
	Work with relevant organizations to publicize tourist activity areas					
	and regulations, including user fee information, through					
	brochures, maps, posters, radio, and television.					
	Develop guidelines and regulations which minimize visitor					
	impacts on tourist sites including:					
	<ul> <li>Rotational systems of tourist area use.</li> </ul>					
	<ul> <li>Designate new tourist sites to allow for rotational site use</li> </ul>					
are implementing tours according to the tour guide certification program.	and to reduce the pressure on existing sites.					
	<ul> <li>Temporary/ seasonal site closure.</li> </ul>					
	<ul> <li>Restrictions on tourist numbers/ tour boat numbers.</li> </ul>					
	Regulate diving and snorkeling activities in the RISL to					
	reduce site congestion, reduce damage to corals and other					
	marine organisms, and increase site safety.					
	Assign SCUBA certification levels for key dive sites.					
	<ul> <li>Establish regulations protecting manta feeding/cleaning</li> </ul>					
	zones of high aggregation.					
	<ul> <li>Control fish feeding activities.</li> </ul>					
	<ul> <li>Limit fish feeding sites.</li> </ul>					
	<ul> <li>Control the amount and type of food given.</li> </ul>					
	<ul> <li>Develop regulations regarding visitor behavior at cultural</li> </ul>					
	and historical sites.					
	Partner with relevant agencies to conduct environmental surveys/					
	research to assess:					
	<ul> <li>Environmental impacts of tourism in the RISL.</li> </ul>					
	<ul> <li>Conduct regular monitoring of key dive sites to assess</li> </ul>					
	long-term impacts from divers and snorkelers.					<u> </u>
	Conduct research into tourist use and impacts of tourists at	1				

Objective	Action	Year	of Imple	ementa	tion	
J		2012	2013	2014	2015	201
	<ul> <li>Support research to determine the impacts of diver</li> </ul>					
	disturbance on fish spawning activities.					
	<ul> <li>Carrying capacity of sites.</li> </ul>					
	<ul> <li>Seasonal vulnerability of important species within sites.</li> </ul>					
	Continue socio-economic surveys of tourism use in the RISL.					
	Create and enforce guidelines for future development/construction					
	of tourist facilities, including energy use and supply.					
	Ensure newly developed tourist sites are multi-purpose, to limit					
	the number of new sites needed, thereby limiting the impact of					
	development in the RISL.					
	<ul> <li>E.g. Develop new cultural sites in conjunction with new</li> </ul>					
	bird-watching tourism.					
	Work with relevant agencies to develop educational and					
	awareness material for tourists and locals explaining the					
	environmental and cultural significance of the RISL and how they					
	can help protect it.					
	<ul> <li>Develop a litter awareness campaign to encourage all</li> </ul>					
	visitors to the RISL to reduce the amount of trash they					
	produce and take all trash with them when they leave,					
	including food scraps and cigarette butts.					
Strengthen and	Identify cultural sites to be tourist attractions.					
enhance the cultural	Build infrastructure to support visitors.					
aspect of Koror State's	Koror State Department of State and Cultural Affairs to develop					
RISL visitor	cultural heritage tourism guidelines and training.					
experience.	Koror State Department of State and Cultural Affairs to develop					
✤ By 2015 the	cultural site maintenance plan.					
cultural heritage of	Locate visitor arrival points and facilities away from the					
at least three	immediate environs of cultural sites to minimize site					
tourism sites have	degradation from trash dumping, foot traffic and the					
been identified and	construction and maintenance of tourist structures.					
developed as part	Develop interpretive and other signage in the Palauan and English					
of the RISL visitor	languages to educate and inform visitors about the site and					
experience.	appropriate behavior within the site.					
By 2015 cultural	Promote the importance and value of cultural heritage tours to					
heritage training	operators.					
for tour guides has	Conduct FAM tours for operators.					
been developed	Work with Palau Visitors Authority, Belau Tourism Association					
and incorporated	and others to promote cultural heritage tours to visitors.					
into the tour guide	Conduct survey in 2016 to assess the number of tour operators					
certification	which have integrated traditional cultural resource tours into their					
program.	programs, and their adherence to tour guide training					
<ul> <li>By 2016 at least</li> </ul>	recommendations.					
25% of tour						
operators in the						
RISL have						
integrated						
traditional cultural						
resource tours into						
their tour						
programs.						
Promote the	Identify historical sites/features to be tourist attractions.					
historical aspect of						
Koror State's RISL						



Objective	tation of Activities. Action	Year of Implementation					
Objective	Action	2012	2013	2014	2015	2016	
visitor experience.	Develop historical tourism guidelines and training, and	2012	2010	2011	2010	2010	
✤ By 2015,	incorporate into tour guide training.						
guidelines and							
training for tour							
operators have							
been developed							
concerning							
historical sites, and							
incorporated into							
tour guide training.							
Strengthen and	Work with Belau National Museum and Palau Visitors						
enhance the natural	Authority to develop bird-watching tourism in the RISL,						
aspect of the RISL	including:						
visitor experience.	Tours in the RISL dedicated to bird-watching.						
◆ By 2016 new	<ul> <li>Tour operating guidelines and training specific to bird-</li> </ul>						
nature-based	watching.						
tourism ventures	<ul> <li>An assessment of suitable sites for bird-watching.</li> </ul>						
are under	<ul> <li>An assessment of suitable sites for bird-watching.</li> <li>Creation of new pathways, infrastructure, information</li> </ul>						
development,	signs, and species checklists for bird-watching sites.						
particularly	<ul> <li>Note: this may be done in conjunction with the</li> </ul>						
regarding the	development of other new tourist sites, e.g. cultural						
opportunity to	sites.						
build a bird-	<ul> <li>Co-ordinate with Palau Visitors Authority to create</li> </ul>						
watching tourist	tourist information dedicated to bird-watching.						
market.	tourist information dedicated to ond-watching.						
Maintain local	Identify new areas which could be developed as local recreational						
resident access to the	sites.						
RISL and enhance the	Assess the accessibility and quality of facilities at local only sites,						
local Palauan visitor	and develop a plan to construct and/or improve site facilities						
experience/	where necessary.						
recreational use.	Develop BMPs for local site use including:						
By 2016 facilities	✤ Waste disposal.						
at key local only	<ul> <li>Facilities use.</li> </ul>						
sites have been	Regulations on what can be brought in and out (i.e. no						
constructed and/ or	plants and animals to be brought in).						
improved.	<ul> <li>Interactions with wildlife.</li> </ul>						
By 2016 develop	<ul> <li>Anchoring and mooring of boats.</li> </ul>						
best management	<ul> <li>Community maintenance and renovations, including the</li> </ul>						
practices (BMPs)	development of an "Adopt a beach" program.						
for local site use.	Develop an education and outreach program to increase awareness						
	about BMPs for local recreational use of the RISL and the						
	importance of respectful site use.						
By 2016, develop and	Review and strengthen regulations to strictly control any future						
enhance regulations	development in the RISL.						
and monitoring to	Officially designate a Special Management Zone (SMZ) within						
ensure that	the RISL which includes the sand mining operation site,						
development in the	aquaculture sites, and Dolphins Pacific.						
RISL is strictly	<ul> <li>Regulate and control development within the Special</li> </ul>						
controlled, while	Management Zone.						
allowing necessary	<ul> <li>Work with Environmental Quality Protection Board to</li> </ul>						
infrastructure to	establish strict controls and no-expansion limits for the						
support better	current sand mining operation within the SMZ.						
management of the	<ul> <li>Establish a minimum water quality standard for the SMZ.</li> </ul>						
area.	<ul> <li>Establish measures to mitigate the impacts of activities</li> </ul>						
	that violate the minimum water quality standards,						
	including fines.						

Objective	tation of Activities. Action	Year of Implementation					
	Action	2012 2013 2014 2015 20					
	For all areas in the RISL outside of the SMZ development will be	2012	2015	2017	2013	201	
	strictly controlled and limited to the construction of low-impact						
	facilities.						
	Work with the Department of Public Works to create						
	guidelines for construction and building of small scale						
	facilities in the RISL.						
By 2016	Create a Koror State reporting system and review process for all						
develop/enhance	proposed development activities in Koror State.						
regulations and	Work with relevant departments to ensure that development in						
monitoring for	Koror is in adherence with regulations and the Environmental						
development in and	Impact Assessment (EIA) process.						
around Koror to	Partner with relevant agencies to conduct research/monitoring into						
minimize degradation	the impacts of the Malakal sewage outfall on the marine						
and pollution impacts	environment.						
in the RISL.	Partner with relevant agencies to conduct more detailed						
	monitoring/research to determine the impacts of the M-dock						
	rubbish dump on the surrounding ecosystem (plants and animals).						
By 2016 regulations	Establish regulations for vessels entering and mooring/anchoring						
and guidelines have	in Koror State waters.						
been developed to	<ul> <li>Create partnerships with relevant agencies to manage</li> </ul>						
ensure boating safety	visitor boat numbers/traffic and improve existing						
and minimize the	regulations for motorboat registration.						
impact of boating	<ul> <li>By 2015 conduct a socio-economic assessment on waste</li> </ul>						
activities in RISL	disposal for resident and visitor vessels.						
waters, including the	<ul> <li>Create waste disposal regulations and fees.</li> </ul>						
mooring/anchoring of	Establish and promote regulations for anchoring to reduce the loss						
vessels.	and degradation of coral reefs.						
	Develop a formal procedure and task force (including Palau						
	International Coral Reef Center, Environmental Quality Protection						
	Board, Attorney General, Coral Reef Research Foundation, States)						
	to deal with ship groundings within the State (including legislation						
	if necessary).						
	Develop a formal procedure to deal with oil spills within the State.						
	Establish standard search and rescue/recovery procedures within						
	the State.						
	Work with the National Government to develop a State boat						
	operator's license.						
	Work with Division of Transportation, Marine Law and other						
	National Government agencies to define boat channels and/ or						
	implement speed restrictions in areas that have high boat activity,						
	diving/snorkeling activities occur, are ecologically significant or						
	sensitive.						
	Develop and implement comprehensive water safety regulations						
	for Koror State to increase the safety and quality of all water						
	activities and tours in the RISL.						
	Identify partners to help with the removal of abandoned vessels.						
Goal 5: Koror State G	overnment Institutional Capacity Development						
By 2016, regulatory	Review and update the effectiveness of current regulations relating						
and legislative	to management in the RISL, including but not limited to:						
frameworks for	<ul> <li>Fishing license.</li> </ul>						
management in the	<ul> <li>Rock Islands Conservation Act.</li> </ul>						



	ntation of Activities. Action	Year of Implementation						
Objective	Action	2012	2013	2014	2015	2016		
RISL have been	♦ Amend Koror State Public Law No. K6-121-2001	2012	2013	2014	2013	2010		
reviewed and, where	regarding the monetary value of damage to coral reef							
appropriate,	ecosystems located in Koror State's Waters, to include the							
improved.	use of settlement funds to cover legal costs and site							
improved.	restoration efforts (if required), and develop regulations to							
	enforce the act.							
	<ul> <li>Amend boating regulations and licensing.</li> </ul>							
	<ul> <li>Amend boating regulations and neersing.</li> <li>Municipal ordnance 49/69.</li> </ul>							
	<ul> <li>Multicipal ordinance 49/69.</li> <li>Amend the curfew law.</li> </ul>							
	Amend the air rifle regulations.							
	Amend photo permit legislation.							
	Identify gaps/weakness in current regulations and work to create							
	new legislation and regulations, including but not limited to:							
	Create a mandate requiring that all research in the RISL is							
	reported to a centralized database within Koror State							
	Government, and recommendations are provided to help							
	inform management.							
	<ul> <li>Create procedural guidelines for dealing with emergency</li> </ul>							
	situations.							
	Create regulations that state that all commercial activities							
	carried out in the RISL must be permitted by Koror State.							
	Identify where there are exemptions to the regulations, and ensure							
	that there are strict guidelines where this applies. For example:							
	Ensure that all harvesting of timber in the RISL in cases							
	exempted from the ban (i.e. for cultural purposes) are							
	approved by Koror State Government and follow							
	established guidelines.							
By 2016 the capacity	Review the effectiveness of enforcement and surveillance							
of Koror State	activities. Maintain all effective enforcement activities, and where							
Government to	regulations are not being adhered to, assess strategies to improve							
effectively carry out	enforcement.							
enforcement and	✤ Full implementation of Ngemelis Outpost and replication at							
surveillance activities	other sites.							
in the RISL has been	<ul> <li>Establish a database for boat registration/visiting vessels,</li> </ul>							
enhanced.								
cimanecu.	citations, aquaculture, and research permits.							
	Establish a secure VHF channel.							
	Work with other states which share boundaries with Koror State to							
	develop regulations to protect important cross- border areas, such							
	as the German Channel, by coordinating and supporting							
	enforcement of regulations in Koror and neighboring state waters.							
	Improve the capacity of Koror State Conservation and Law							
	Enforcement to carry out enforcement and surveillance activities.							
	<ul> <li>Review and improve the training of State Rangers.</li> </ul>							
	<ul> <li>Ensure adequate staffing and technical support.</li> </ul>							
	<ul> <li>Ensure adequate capacity so that other commitments, such</li> </ul>							
	as monitoring community events, do not interfere with							
	operational capabilities within the RISL.							
	<ul> <li>Deputize select Rangers to enhance enforcement</li> </ul>					ſ		
	authorities where needed.							
	<ul> <li>Establish Standard Operating Procedures (SOPs).</li> </ul>							
	<ul> <li>Establish a department-wide staff ranking system.</li> </ul>	1						
	<ul> <li>Ensure necessary equipment (such as GPS, cameras,</li> </ul>							
	SCUBA gear) are acquired, and expand facilities.							
	Develop procedures for permitting processes and exemptions (e.g.							
	visitor permits, filming permits).							

Objective	Action of Activities. Year of Implementation							
Objective		2012 2013 2014 2015 2						
By 2016, Koror State	Identify organizations which will be implementing specific	2012	2015	2017	2013	201		
Government has	activities, and engage them to carry out required tasks.							
worked to strengthen	◆ Establish Memorandum of Agreements (MOAs) with							
relationships and	organizations involved in the implementation of activities.							
communication with	Strengthen the partnership with key organizations which will be							
organizations	instrumental in the long-term management of the RISL.							
involved in the	Work with key organizations to ensure they have sufficient							
implementation of								
activities, and with	capacity to carry out tasks by the dates required. Develop protocols for issues which are cross-jurisdictional and							
key stakeholders/	1 1 5							
resource users.	involve several agencies or levels of Government.							
icsource users.	Strengthen communication between internal and external key							
	partners, including the sharing of key information/data.							
	<ul> <li>Develop and maintain a database for all information</li> </ul>							
	relevant to the RISL.							
	Create a website dedicated to the RISL to allow for the effective							
	sharing of information, including visitor information, reports,							
	regulations and zones, maps, links to partners, and ongoing							
	projects.							
	Strengthen the relationship with tour operators, including:							
	Continue to strengthen communication and cooperation							
	between Koror State and tour-operators through regular							
	meetings, and liaison with tour related agencies/bodies.							
	Work with tour-operators to develop a coral reef							
	monitoring program to assess diver and snorkeler impacts							
	on key dive and snorkel sites, increase environmental							
	awareness, and strengthen relationships between the							
	government and tourism industry.							
	Strengthen the relationship with fisheries co-operatives and							
	fishermen associations.							
	Identify key stakeholders/ resource users for the RISL, and work to							
	include them in the management process.							
	<ul> <li>✤ By 2013 conduct socio-economic surveys to identify key</li> </ul>							
	resource users and stakeholders.							
	<ul> <li>✤ By 2014 involve identified stakeholders in the 2 year</li> </ul>							
	review process/ community consultation.							
By 2016 establish	By 2013 designate Ngerumekaol Protected Area and Ngerukewid							
links with other	Islands Wildlife Preserve to become part of the Protected Areas							
management	Network (PAN), and consider designating other sites to PAN.							
programs at a	By 2013 develop the administrative capacity to meet requirements							
national, regional and	as a United Nations Educational, Scientific, and Cultural							
international level to								
better manage the	<ul> <li>Organization (UNESCO) World Heritage Site, including reporting.</li> <li>✤ Coordinate with Palau International Coral Reef Center,</li> </ul>							
RISL.								
MBL.	Belau National Museum and other organizations for							
	monitoring and reporting required by UNESCO and the							
	World Heritage Committee and its relevant advisory bodies.							
	<ul> <li>Establish a UNESCO World Heritage Site visitor</li> </ul>							
	information kiosk and displays, integrated as part of							
	existing visitor centers (Belau National Museum, Palau							
	International Coral Reef Center).							
	Investigate the feasibility of linking the RISL to other regional and							
	international conservation programs.							



# **Finance and Budget**

Adequate financial support must underpin all management efforts in the RISL. Management of the RISL is cross-cutting, as reflected in this Management Plan, and will involve all State departments, authorities and bodies. The respective State departments/agencies will need to develop their budgets to address their detailed roles and responsibilities for management of the RISL. As the Koror State Department of Conservation and Law Enforcement is the State Government agency primarily responsible for management of the RISL, its entire budget is devoted to the management area. The current department budget is allocated to management costs that include personnel, fuel, boat and vehicle maintenance, supplies, marine buoys and channel markers, Jellyfish lake improvements, and communication. Partners are also expected to be financially responsible for management activities that they are involved in. For instance, it is expected that much of the costs of research will be met by the organizations conducting these activities.

It is expected that the costs of managing the RISL will increase, along with the increased management efforts stipulated under this Management Plan. Increased funding will be required for areas such as:

- Additional staff, to adequately implement activities, including the development of regulations and zones, increased enforcement efforts, and the development of specific programs and plans.
- Research.
- Training.
- On the ground activities.
- Capital assets, such as boats and equipment.
- Infrastructure.
- Communication meetings with partners and key stakeholders.
- Education.



64

Funds for managing the RISL are generated from the sale of the Rock Islands and Jellyfish Lake permits to tourists and other related user fees. In 2011, the sale of these permits generated over \$3.4 million. This revenue goes directly to Koror State Government, and is then appropriated annually to the management of the RISL. In the past, when necessary, the State Government has also passed supplementary budgets to help meet unexpected costs. Koror State Government recently established a reserve fund that requires three percent of the funds generated from the Rock Islands Management and Conservation Act to be placed into an account, which can be used in emergency situations relating to the RISL. This is a possible additional source of money to the annual budgets, if needed.

It is expected that the recent increase in fees for the RISL tourist use permits will result in an increase in revenue for the State, and that this money would be allocated to management activities. The allocation of two conservation areas to PAN, as stipulated under this Management Plan, will also result in access to PAN funding for management activities. The recent inscription of the RISL as a UNESCO World Heritage site should result in greater opportunities to receive international grants and other forms of financial assistance.

A five year projected budget will be created for management of the RISL, with assistance from PCS. Annual management budgets will also be developed, based on annual work plans. These budgets will help the Koror State Government effectively manage and justify their costs, and help in the application for additional funding.



# **Chapter 4: Monitoring and evaluation**

# Monitoring and evaluation of the effective implementation of the Management Plan

Throughout the five years of the Management Plan, it is important for managers and partners to be able to track that it is being effectively implemented. Outcomes from key objectives, and outputs from key activities in meeting those objectives, can be used as benchmark indicators for each goal to show that the Management Plan is on track and being implemented effectively (see Table 8). Throughout the implementation of the plan, Koror State will be expected to monitor the effective implementation of all activities and objectives, and will be expected to have completed all components of the plan along that timeline. This evaluation component is an important part of adaptive management, with self-checks helping managers keep on track, and update sections of the plan which have been found to be unrealistic for implementation.

Benchmark i	Benchmark indicators to track progress of the RISL Management Plan									
Goal	Benchmark Indicators	Jul- Dec 2012	Jan- Jun 2013	Jul- Dec 2013	Jan- Jun 2014	Jul- Dec 2014	Jan- Jun 2015	Jul- Dec 2015	Jan- Jun 2016	Jul- Dec 2016
Goal 1: Biodiversity/	Surveys of valuable food fish species, including fish habitats, have been conducted.									
Natural System Health	Protected areas have been created in the RISL to maintain the health of key species.									
Enhancement	Biological surveys have been conducted on key species and ecosystems, including turtles, dugong, sea cucumbers, birds, plants, ants and marine lakes.									
	Research has been conducted into key climatic stresses, ecosystem resilience and BMPs for shoreline erosion.									
	Strategies have been developed to enhance the resilience of ecosystems in the RISL to climate change, by reducing non-climatic stresses.									
	Strategies to deal with invasive species have been developed, including a comprehensive biosecurity plan.									
Goal 2: Subsistence and	Fisheries regulations and zones have been created for the RISL, which guide subsistence and commercial fishing activities.									
Commercial Fisheries	Research has been conducted into sustainable harvest rates for key food fish.									
Improvement	Educational campaigns have been conducted to ensure knowledge and compliance of fisheries zones and regulations.									
	Aquaculture guidelines and regulations have been created and applied to the RISL, which control commercial aquaculture projects within the area.									
Goal 3: Cultural and	State registers for cultural and historical sites/features have been established.									

65

#### Table 8. Benchmark indicators to track progress of the RISL Management Plan.



Goal	Benchmark Indicators								Jul-	
		Dec 2012	Jun 2013	Dec 2013	Jun 2014	Dec 2014	Jun 2015	Dec 2015	Jun 2016	Dec
Historical Preservation	Protocols and plans have been developed for the protection of cultural and historical features/sites.	2012	2013	2013	2014	2014	2013	2013	2010	201
	At least three village sites that are in critical need of care or rehabilitation have been identified and a plan for their rehabilitation developed, in order to preserve them for the future.									
	Social surveys have been conducted to gauge awareness about the RISL's cultural value.									
	Programs designed to increase awareness about the cultural value of the RISL are implemented, including educational awareness campaigns, and youth and school programs.									
Goal 4: Tourism,	The tour guide certification program has been implemented.									
Recreation, and Economic Enhancement	Guidelines requiring that all tour guides have adequate English and/or Palauan language skills have been developed.									
	Enforcement and monitoring programs have been created to ensure that tour operators are in compliance with regulations.									
	Cultural sites to be used for tourism have been identified.									
	Guidelines and training for cultural tourism are developed and implemented.									
	At least 25% of tour operators in the RISL have integrated traditional cultural resource tours into their tour programs.									
	Regulations have been reviewed and strengthened to strictly control any future development in the RISL.									
	Zones have been designated which control development, including a Special Management Zone, where current significant development is restricted to.									
	A boat operator's license has been created in partnership with the National Government.									
	Standard search and rescue procedures within the State have been established.									
Goal 5: Koror State Government	Regulatory and legislative frameworks for management in the RISL have been reviewed and, where appropriate, improved.									
Institutional Capacity Building	Koror State has created mechanisms that build the internal capacity to effectively carry out enforcement and surveillance.									
	Memorandum of Agreements have been established with partnering organizations involved in the implementation of activities for this Management Plan, and understanding of roles and responsibilities has been achieved.									
	Koror State has designated <i>Ngerumekaol</i> Protected Area and <i>Ngerukewid</i> Islands Wildlife Preserve to become part of the Protected Areas Network (PAN), and established a closer relationship with PAN.									



# **Review of the Management Plan**

It is an important part of effective management to have a review process, whereby the implementation of this Management Plan can be assessed. Midway through the five year Management Plan, in 2014, the representative agencies of the Rock Islands Management Plan Executive Committee (RIMPEC) will hold a review of the Management Plan, which will be open to the wider community and stakeholders for input.

The review process will involve assessing whether all aspects of the plan are being implemented according to schedule. The monitoring and evaluation benchmark indicators (see Table 8) can be used as a large part of this assessment. The process will look at what areas are falling behind and what activities have failed to be implemented. The review will then look at ways to help improve any such issues, and whether the actions which are proving to be difficult to implement in reality need to be changed or delayed. The review will also update the plan with any additional activities proposed, and any additional information. In this way the Management Plan should be viewed within the framework of adaptive management, with a continual cycle of improvement and redesign, rather than as a static document.

The review process will involve RIMPEC and members of the core planning team. The Executive Committee agreed that the Koror State Legislature, departments, boards, and traditional groups that are currently represented in RIMPEC will be represented during the review process. Community and stakeholder consultations will also be conducted. This will be an important chance to gather any community feedback about management efforts in the RISL, particularly regarding any major changes to management guided by this Management Plan.

The plan will also be reviewed at the end of its designated life-span, in 2016, and a new five year Management Plan will be created. It is intended that all activities within this plan will have been implemented by that stage, and that new activities will be developed to build upon these five years of management.

# Monitoring and evaluation of resources

Monitoring and evaluation is an essential part of resource management. Assessments of the health of ecosystems and resources are conducted to inform managers of the state of conservation targets.

Koror State will adopt Palau's Protected Area Network Marine Monitoring Protocols for monitoring marine ecosystems in the RISL. The Palau International Coral Reef Center will be primarily responsible for marine monitoring.

The national forestry monitoring protocols, being developed in 2012, will be used to monitor terrestrial ecosystems in the RISL. The Bureau of Agriculture will be primarily responsible for terrestrial ecosystem monitoring.



# **Chapter 5: Zoning and Legislative Background**

# **Rock Islands Southern Lagoon Area Zoning**

#### **Current Zoning**

The entire Rock Islands Southern Lagoon is zoned as a conservation zone, which allows multi-use activities, including recreational use, subsistence use and limited commercial use. As a conservation zone, development is limited in the area, and resource use is regulated by legislation.

The RISL also currently has three specific zones: Conservation Areas; Tourist Activity Areas; and Personal Watercraft Zones (see Figure 2). Tourist Activity Areas designate land sites which tourists can enter, as

long as they have a valid User Permit issued by Koror State. Rock Islands which are not tourist activity areas are reserved for the exclusive use of Palauans and local residents. The four designated Personal Water Craft Zones are established for the use of jet skis and other similar watercraft.

There are six Conservation Areas in the RISL: Ngerukewid Islands Wildlife Preserve; Ngkisaol Sardines Sanctuary; Ngerumekaol Conservation Area: Ngemelis Island Complex; Ngederrak Conservation Area: and Ngerkebesang Conservation Zone. These Conservation Areas are afforded greater conservation protection, through regulations controlling resource use and access, such as no fishing, no hunting or no entry. Ngermalk and Long Island Park is a Conservation Area technically outside of the RISL, but acts as a buffer site.

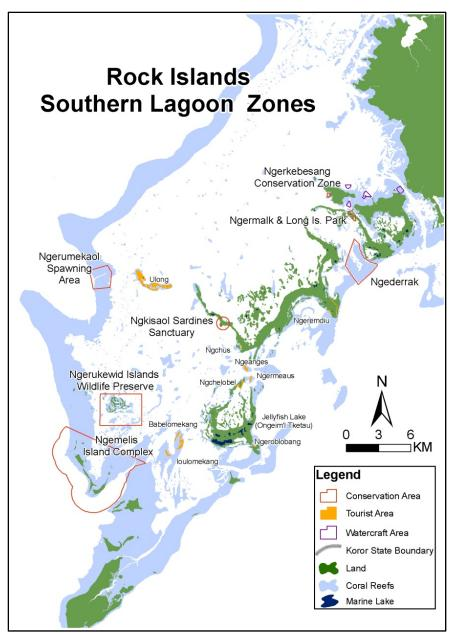


Figure 2. Current Rock Islands Southern Lagoon zones.

68



#### **Future Zones**

This Management Plan seeks to build on the existing zones in the RISL, to allow managers better control of resource use and activities, and to make regulations clearer for key stakeholders and resource users. These zones will be developed throughout the five years of this Management Plan, particularly in the first 2 years of implementation.

Two new Conservation Areas will be created to help enhance natural system health: a "wildlife preservation reserve" at *Kmekumer* Islands, for the protection of Hawksbill nesting beaches, nesting turtles and eggs; and a protected area for the known spawning site for *kemedukl* (humphead parrot fish).

Several new fisheries zones will be created, including: an invertebrate no-harvesting zone in the RISL; a recreational tourists' fishing zone, to limit impacts by visitors; and no-take zones, informed by the findings of the fish surveys and other information on critical/breeding habitat. These zones are designed to strengthen the regulations on fishing within the area and ensure greater sustainability of fisheries, while still allowing subsistence fishing in almost all of the RISL. These restrictions on fishing by tourists, added to the existing restrictions on commercial fishing, act to prioritize fishing for the local community. Koror State will also create an aquaculture zone, to limit and control aquaculture development and any associated impacts.

In order to control and limit development within the RISL, Koror State will designate a Special Management Zone (SMZ) within the RISL which includes the sand mining operation site, aquaculture sites, and Dolphins Pacific. All such development projects will be restricted to this zone. Development in the rest of the RISL will be extremely minimal, in accordance with its status as a conservation zone.

# **Rock Islands Southern Lagoon Legislation**

Management of the Rock Islands Southern Lagoon is currently governed by the 2009 Rock Islands Management and Conservation Act (Koror State Public Law No. K8-207-09), with amendments as per the Koror State Public Laws No. K8-209-09, K9-245-2011, and K9-248-2011. A number of other State Laws also pertain to the RISL, which regulate resource use, tourism and recreational activities, and designate protected areas within the management area (see Table 9). National domestic fishing laws also apply to the RISL and are enforced by national enforcement officers at the Division of Fish and Wildlife. Additional National regulations that control access to specific areas in the RISL have been reinforced by State Law.

All existing regulations relevant to the RISL will be reviewed under the Management

Plan, and amended or updated where necessary. A number of new regulations will be created under this Management Plan, including regulations relating to fishing, aquaculture, tourism, development, and boating.

Table 9. Summary of Koror State Acts and Regulations relevant to the Rock Islands SouthernLagoon.

¥ 20

72

Koror State Acts and Regula	Koror State Acts and Regulations relevant to the Rock Islands Southern Lagoon							
Regulation	Purpose	Reference	Effective					
General Resource Use								
Rock Islands Management and Conservation Act	Designates tourist activity areas and establishes the fees and use of Rock Island Use and Jellyfish Lake permits.	K8-207- 2009, K8-209-2009	2009					
Marine Tour Guide Certification	Requires the presence of a licensed Marine Tour Guide on all commercial marine tours to the Rock Islands and/or the water of Koror State; and provides penalties for violations.	K9-233-2011	2011					
Prohibit construction in the Rock Islands of Koror	Prohibits any kind of construction building on the Rock Islands, except the construction or improvements made by KSG.	K9-122-10	2010					
Fisheries Management Act	Regulates the taking and selling of <i>Bekerkard el</i> <i>Tiau, Tiau, Basloki</i> , and <i>Meleches</i> .	K9-243-2011	2011					
Harvesting of sea cucumbers	Establishes a moratorium on the harvesting of sea cucumbers, prohibiting the harvesting, taking, possession and sale of all species of sea cucumber, for a period of three years.	K9-247-2011	2011					
Fishing License (Commercial)	Regulates commercial harvest of marine resources, and prohibits use of damaging fishing techniques.	K4-68-95	1995					
Fishing License Amendment (Non-Commercial use)	Prohibits non-Palauan citizens from fishing from land on Koror Island. Fishing license permits fishing from a boat or registered watercraft only.	K7-138-2003	2003					
Sardine harvesting restrictions	Prohibits the sale of sardines ( <i>mekebud</i> ) and restricts fishing or capture of sardines ( <i>mekebud</i> , <i>merau</i> , and <i>teber</i> ) at certain areas and for 4 days before and during full moon.	K6-95-99	1999					
Land Crab Act ( <i>rekung el</i> daob, rekung el beab, kesuar)	Prohibits the taking, possession, and sale of live or dead land crabs during certain times (3 days before and during full moon). Prohibits the taking of undersized (smaller than 3 inches) or berried crabs at any time.	K7-140-2003	2003					
Harvesting and cutting of vegetation in mangroves.	Prohibits the harvest/cutting of vegetation in mangroves and wetlands below the high tide line.	K6-110-2000	2000					
Harvesting restrictions in the Rock Islands, Decree by <i>Ngarameketii</i> , Chief Council	Prohibits harvest of any marine or terrestrial life by non-residents of the State, and the taking of domestic animals to the Rock Islands.		1973					
of Koror Economic and non-economic values of coral reef ecosystems	Recognizes the economic and non-economic values present in coral reef ecosystems in Koror State waters, and authorizes the Governor to put in effect rules and regulations to enforce this Act.	K6-121-2001	2001					
Prohibit Shark Feeding	Prohibits the feeding of sharks in the waters of the State of Koror, and provides penalties for violations.	K8-186- 2007	2007					
Prohibit Fishing at Dive and Snorkel sites	Prohibits fishing activities or possess any fish or fishing gear within 100 yards of dive/snorkel sites.	K8-191- 2007	2007					
Historical and tangible cultural property permit review and fees	Provides for Koror State legislative review of permits issued by the national government Division of Cultural Affairs as provided by 19 PNCA 134 (historical sites and tangible cultural property) and the creation of a \$100 permit fee.	K8-183-2007	2007					
Permit for Shell Collection	Regulates the collection of shells, except for scientific purposes or for food.	MO 46-69	1969					

70

(0

W

Regulation	Purpose	Reference	Effective
Photo Permit (commercial use)	Regulates commercial photography (still and movies) and the fees of motion picture permits as determined by the Governor.	K8-202-2008	2008
Protected Areas			
<i>Ngemelis</i> Islands Conservation Zone	Establishes a "no fishing" zone for all area within one mile of <i>Ngemelis</i> Islands complex. Prohibits the taking of flora and fauna from, and introduction of flora and fauna into, the <i>Ngemelis</i> Islands complex.	K9-229-2010	2010
<i>Ngerukewid</i> Islands Wildlife Preserve and <i>Ngerumekaol</i> Spawning Area	Prohibits transport of firearms or other weapons capable of killing or capturing birds, animals or marine life, bans transport of domestic animals, use of fire or cutting, destroying or removing plants. Prohibits fishing, killing, trapping or possession of fish at any time.	K6-101-99	1999
Ngkisaol Sardine Sanctuary	Prohibits fishing, hunting or taking of sardines ( <i>mekebud</i> , <i>merau</i> and <i>teber</i> ) within 100 yards. Prohibits fishing, hunting, taking or disturbance of all marine flora and fauna.	K6-95-99	1999
Ngederrak Reef Area	Establishes <i>Ngederrak</i> as a permanent conservation area. Prohibits fishing, hunting or taking if any marine flora and fauna.	K9-234-2010	2010
<i>Ngerkebesang</i> Conservation Zone	Prohibits fishing, hunting, taking or disturbance of any marine flora and fauna.	K7-136-2002	2002
Soft coral arch, cemetery reef, and all marine lakes	Prohibits fishing, hunting or taking of any marine flora and fauna (within 100 yards).	K6-95-99	1999
Boating		L	•
Boat Registration Act	Requires motorboat owners to register boats to operate within state waters. Registration is for a one year period, from the date of registration.	K8-184-2007	2007
Cruising Yacht Permit (non- commercial)	Requires permits to be obtained by owners or operators of cruising yachts when such yachts anchor, moor or dock within the territorial waters of the state of Koror.	K9-218-2010	2010
Live aboard Vessels	Limits the number of live-aboard vessels operating in KS, bans operation of new vessels, and established permit fees.	K8-213-2009	2009
Prohibit motorboat operation at <i>Kereker ra Kosiil</i>	Prohibits motorboat operation.	K7-130-2002	2002
Jet ski and similar motorized personal watercraft	Establishes safety and operational regulations for personal watercraft and designates 4 water sport zones.	K7-139-2003	2003



# **Chapter 6: Background Information/ Description of the Management Area**

# Geology


Millions of years of uplifting, erosion, and other processes have resulted in great geological diversity within the RISL, including high- and low-lying limestone "Rock Islands", coral reefs, marine lakes, and caves.

The RISL is enclosed by a vast barrier and fringing reef system that is well developed and continuous on the west side, and less developed on the east side. This reef system, enclosing a shallow lagoon with an estimated area of over 120,000ha, contains approximately 683 patch reefs and 11.6 km of fringing reefs (Yukihira *et al.*, 2007).

Within the RISL, there are over 440 karstic islands (Yukihira *et al.*, 2007). These islands are carbonate fossil islands formed during the Miocene era. Coral reefs were uplifted to form limestone islands, which have eroded over millions of years to form the iconic islands known today as the Rock Islands (Colin, 2009).

The majority of islands are rugged and steep, although there are a small number of low islands on the barrier reef. Many islands display distinctive mushroom-like shapes, with sea-level notches creating overhangs extending around their perimeters, which are believed to have formed from chemical, biological, and physical processes (Corwin et al. 1956; Hodgkin 1970; Colin 2009). Over time, rainwater has dissolved the interior of many of the Rock Islands, creating features such as fissures, sinkholes, caves, arches, and speleotherms.





Within the Rock Islands, there are approximately 52 marine lakes, which are bodies of seawater surrounded by land and connected to the lagoon via fissures and tunnels in the limestone rock (Colin, 2009). These unique lakes were formed approximately 10,000 years ago, when higher sea levels filled depressions in the limestone islands.


# **Biodiversity**

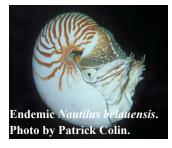
#### **Marine Ecosystems**

726

The RISL has an exceptional diversity of marine ecosystems, including barrier reefs, outer reef channels and passes, southern lagoon shallow flats, reef basins, lagoon patch reefs, Rock Island fringing reef slopes, Rock Island inner basins and coves, marine lakes, mangroves, seagrass and algal beds (Colin, 2009).

The fringing reefs surrounding the intricate arrangement of Rock Islands, found from secluded inner basins and coves to the reefs lining the Rock Island bays, create a multitude of habitats, each supporting a distinct set of species (Colin, 2009). The Rock Island fringing reefs are so unusual and spectacular that one site is popularly called Rembrandt's Wall. On the steep reef slopes, the unique underwater habitats are found in few places in the world, with an unusual species composition and abundance of typically more cryptic species. This fringing reef habitat is also the home to several newly described species, including the Latent Slingjaw Wrasse, (*Epibulus brevis*) (Carlson et al. 2008), and several sea squirts (*Stolonica limbata, Aplidium controversum, Rhopaalea circula*) (Monniot and Monniot 1996); Monniot and Monniot 2001).





The deep reef habitats further our from the Rock Islands support important species, such as precious black corals and a chambered nautilus endemic to Palau, *Nautilus belauensis*. The open ocean that surrounds most of the Rock Islands supports a rich diversity of species, including sharks and cetaceans, and boasts a rich pelagic fishery.

The marine lakes of the Rock Islands are unique marine ecosystems, supporting assemblages of habitats and communities of organisms found nowhere else in the world. Their value as "natural marine laboratories" for

basic ecological research is world-renowned. The marine lakes, ranging in depth from two to 60m, have physical, biological and geological features that make each lake remarkable and unique. The most well known marine lake is *Ongeim'l Tketau*, or "Jellyfish Lake", which is famous for its golden jellyfish (*Mastigias papua etpisoni*). The endangered estuarine crocodile has been reported in several of the Rock Islands' marine lakes, although the lakes are not believed to provide breeding habitat (Messel and King, 1991).



73

Mangroves are present in small patches in some protected coves and marine lakes. Important populations of baitfish, including the gold-spotted herring, are associated with these mangrove stands (e.g. at *Ngkisaol*). Seagrass beds are found in several areas, particularly near *Ngemelis*, and provide feeding grounds for the endangered green sea turtle (*Melob*) and the dugong (*Mesekiu*).

### **Terrestrial Ecosystems**

The forested Rock Islands are diverse and complex terrestrial ecosystems, providing important habitat for rare birds and animal species. Although only covered with a thin soil layer, with a steep and rugged karstic substrate, the Rock Islands are densely vegetated and species rich. There are two main forest types within the RISL: the dominate limestone forests, and strand forests along the back beaches. The sandy beaches also support rare vegetation and nesting sites for endangered species, such as the Hawksbill turtle.

#### **Species Diversity**

#### Corals

Located in the center of the Indo-Pacific, Palau is one of the most biologically diverse marine areas in the world, with hard coral diversity comparable to the highest coral diversity areas recorded in Indonesia, the Philippines and Australia (Maragos 1994). Palau has the most diverse coral fauna of Micronesia (Golbuu, 2000). More than 400 species of hard corals (Maragos *et al.*, 1994) and 150 species of soft corals (Fabricius *et al.*, 2007) have been recorded in Palau, with at least 385 coral species estimated to be found in the RISL (Victor, 2009).

#### Fish, Sharks and Rays

More than 1,350 species of marine fish have been recorded in Palau (Meyers, 1999), with at least 746 species of fish occurring in the RISL (Maragos *et al.*, 1994). The RISL also has a high diversity of sharks, with at least 13 of the 17 reported shark species in Palau observed at the famous blue corner within the RISL (T. Bornovski, pers. comm.). Manta rays are also found within the RISL, with the German Channel known to be an important feeding and breeding area.

#### Herpetofauna

Both the endangered Hawksbill sea turtle (*Eretmochelys imbricate*) and the endangered green sea turtle (*Chelonia mydas*) are found within the RISL. Palau has the only Hawksbill sea turtle (*ngasech*) nesting sites in Micronesia, and the Rock Islands provide Palau's most important nesting areas for this species (Maragos *et al.*, 1994).

The saltwater crocodile, which is the only native crocodile in Palau, (Russello *et al.*, 2006), is regularly observed in the RISL (Nash *et al.*, 2009).

All of Palau's confirmed endemic herpetofauna have been found to be present in the RISL (Crombie and Pregill, 1999). Individual Rock Islands or island groups have exclusive endemic herpetofauna, that include the following species: *Platymantis pelewensis*, *Gehyra brevipalmata*, *Gekko* sp. (not described), *Lepidodactylus paurolepis*, *Lipinia leptosoma*, *Spenomorphus scutatus*, *Spenomorphus* sp. nov. (not described), and *Ramphotyphlops acuticaudus*.







#### Mammals

Palau is home to the only population of the vulnerable dugong (*Dugong dugon*) in Micronesia. Palau's dugong (*mesekiu*) population is the most isolated in the world, making it of critical conservation concern (Nishiwaki and Marsh, 1985). Palau's small dugong population is under imminent threat of extinction if the number of dugongs killed each year does not decrease. The RISL contains some of the most important habitats for dugong in Palau, including Malakal harbor, and the seagrass beds in the *Ngederrak* Reef Conservation Area, which are important foraging and resting areas. Of the 30 dugong sighted during a survey in Palau in 2008, 24 were sighted in the RISL.

At the beginning of 2012, a survey of cetaceans in Palau found five species, including the Sperm Whale, the Pygmy Killer Whale, the Melon-headed Whale, the Spinner Dolphin, and the Pan-tropical Spotted Dolphin (O. Andrews, unpublished data).






The two native terrestrial mammals in Palau, the Marianas flying fox (*Pteropus mariannus pelewensis*) and the Polynesian sheath-tailed bat (*Emballonura semicadata*), are both found within the RISL. *Ngeruktabel* contains a large roosting population of *P. mariannus*, with as many as 500 bats.

#### Birds

The RISL is home to all of Palau's endemic, regionally-restricted and endangered birds. Fifty-three of Palau's 151 bird species have been observed in the Management Area (Pratt and Etpison, 2008). The RISL

appears to act as a refuge for several important bird species. The endangered Micronesian Megapode is found throughout the Rock Islands. A study in the 1990's found the near- threatened Nicobar Pigeon (*Caloenas nicobarica pelewensis*) to be the most abundant in the Rock Islands (Engbring, 1992), and subsequent studies have found their numbers to be increasing in the RISL (VanderWerf, 2007). The RISL is also extremely important to the endemic Giant Whit-eye (*Negazosterops palauensis*), the Palau ground dove (*Gallicolumba canifrons*), the Audubon's shearwater (*Puffinus lherminieri*), the bridled tern (*Onychoprion anaethetus*) and the black-naped tern (*Sterna sumatrana*). All terrestrial habitats within the RISL have been designated as Important Bird Area (Holm *et al.*, 2008).





#### Invertebrates

The RISL contains important marine invertebrate species, including seven giant clam species, the giant top shell snail *Trochus niloticus*, oysters, sea cucumbers, mangrove and coconut crabs, and lobsters. The Palauan endemic nautilus (*Nautilus belauensis*), which is the second largest nautilus in the world, is commonly found in the deeper outer reefs of the RISL. A rapid ecological survey in the 1990's found 47 species of macro-invertebrates (other than corals) in the RISL. However, these figures need updating.



76

There is less known about terrestrial invertebrates. However, studies have shown relatively high diversity of land snails, with 15 species found in the RISL (Rundell, 2005).

#### Plants

The RISL contains 55 out of Palau's 130 endemic terrestrial plant species, and of these species, 31 are restricted to the Rock Islands (Kitalong Hillmann *et al.*, 2008; Costion *et al.*, 2009). Previous studies found that the *Ngerukewid* Islands Wildlife Preserve alone included 113 native plant species, 30 of which are endemic (Birkeland and Manner, 1998). The RISL also contains a number of endangered species, including *Cycas micronesica, Ponapea palauensis* and the endangered endemic palm, *Hydriasteke palauensis*. Further studies are needed to understand the diversity and status of terrestrial plants in the RISL.



The RISL also contains a high diversity of marine plants, and has at least 57 taxa and 119 species of algae, including green, brown, red and blue-green algae. Nikko bay has an exceptionally rich algal flora, with over 75 species. Nine of the 10 seagrass species in Palau are found within the RISL (Ohba *et al.*, 2007).

# **Cultural/ Historical Values**

¥ > < 7 % (


The Rock Islands and the surrounding marine areas that make up the RISL Management Area are an integral part of Palau's cultural identity, both in the present day and historically. Many families continue to visit the RISL to fish, glean, relax and barbecue on the white sandy beaches, just as past generations did. The area also provides a source of local coconut fronds and pandanas leaves for traditional handicrafts, as well as an inspiration for local artists who interpret the stunning scenery and wildlife through traditional and modern art forms.

The Rock Islands, or "*Ocheall*", meaning "Rocky Place", hold clues to Palau's pre-history and migration history, though prehistoric rock paintings, archaeological remains of abandoned settlements, and a rich oral history. The people of Koror and other areas of Palau trace their ancestry to the Rock Islands, and oral histories of these areas recount the movement of people from the Rock Islands throughout Palau (Nero, 1987).

The Rock Islands have been occupied by people for thousands of years, with evidence of humans at Ulong Island over 3100 years ago. The earliest human settlement in the Rock Islands is believed to date back to 650 AD, at *Uchularois, Ngemelis* (Nero, 1997). However, permanent villages in the RISL were first established around 1200 AD. Rock Island villages were gradually abandoned from 350-100 years ago, due to drying climates and economic difficulties.



Ancient stonework villages and features showing the history of Palauan communities throughout the ages can be found on many of the Rock Islands. Major stonework sites include stone platforms, terraces, walls, wells, and canoe jetties. A variety of ancient deposits have been found, including shell and stone tools, ornaments, shell rings, ceramics, food shells, fish and animal bones. Recent studies have shown that one of the oldest cultural sites in Palau is located at Ulong Island, with deposits dating back 3000 years (Clark 2005). Human bones from a cave burial site on *Chomedokel* Island have been dated to range from 200 BC to 900 AD, indicating the long history of cave burial in the Rock Islands. Caves and shelters were used for human burials in the Rock Islands for almost 2000 years.







Prehistoric rock paintings can be found throughout the RISL management area, including at *Metuk ra Bisech, Ngeruktabel*, Ulong and Eastern Koror (*Ngermid*). The paintings at Ulong are believed to be one of the oldest art sites in the Pacific (Clark, 2005).



♥≥●₹₹₿₢



The Rock Islands were also visited by people from the neighboring island of Yap, who traveled roughly 250 miles to carve large stone money disks from aragonite, a type of limestone common in the Rock Islands. The remains of stone money quarries and stone money dating back to around AD 1500 can be found in the RISL.



The RISL also contains relics from more recent historical events involving other countries. One of the first recorded encounters with Europeans took place at Ulong Island in 1783, when Captain Henry Wilson and the crew of the East Indian ship "the Antelope" took refuge on the island after being shipwrecked on a nearby reef (Osborne, 1966). Jungle-covered ruins of a military base, built during the German occupation of Palau, can be found on *Ngeruktabel* Island.

78

The Rock Islands were an important area during World War II, with fighting between Japanese and American forces. There are many World War II relics spread throughout the area, including the remains of Japanese lookouts, unexploded ordnance, abandoned equipment, gun emplacements, and sunken ships and planes.

# **Fisheries Values**

The waters of the RISL have been an important fishing area for the people of Palau for thousands of years, particularly during the long period of village settlement in the Rock Islands. Due to a limited ability to grow crops on the islands, marine resources were the major food source for these communities. Important marine foods harvested included inshore and pelagic bony and cartilaginous fish, turtles, mollusks, sea urchins, crabs, lobsters, saltwater crocodiles and dugongs. Shells were also widely used to make tools, such as knives, chisels and scrapers, cooking and eating utensils, ornaments, ceremonial items, and shell money.

Archaeological deposits show the history of marine resource use through time. During the earliest human activity on the islands, from 3100 years ago, marine resource use focused on the collection of easily accessible foods, such as large clams and inshore fish species. When more permanent settlements were established from 1200 AD, the use of marine resources greatly increased, with an estimated total population of between 4000 and 6000 people in the Rock Islands relying on fisheries as the main food source (Masse *et al.*, 2006). The diversity and numbers of fish caught increased during this time, and included pelagic fish such as tuna and mackerel sharks. Archaeological deposits indicate fish stocks were overharvested and did decline during the period of permanent settlement, with several species showing a significant reduction in size. There is also evidence that the easily accessible large clams harvested thousands of years ago were significantly depleted to the point where people had to seek other species for food.

After the Rock Islands villages were no longer inhabited, Palauans continued to fish and harvest in the RISL. As the RISL surrounds Koror, the major population center of Palau, the area continues to be an extremely important and heavily relied on area for fisheries. Many locals practice subsistence fishing, and the fish caught are an important food source for many families. An increase in the number of boats owned by local families over the last decade or so has helped people gain easier access to fish stocks. However, there is considerable concern about the decline in fish stocks for many species, both in size and abundance. For ceremonial purposes where a large number of fish is needed, this can mean a considerable amount of fishing time.



The area is also important for commercial fisheries, and therefore an important source of income for local commercial fishermen. However, there are regulations in place which ban non-locally owned commercial enterprises from fishing in the RISL, which therefore limits the commercial fisheries in the area.



### **Tourism/Recreational Values**

Tourism is the most economically important industry in Palau, being the largest income source for the nation's private sector. Expenditure by international visitors in 2005 was estimated to have equaled ~45% of Palau's GDP (TACP and Clark, 2008). The tourism industry in Palau is continually growing, with the number of tourists visiting Palau doubling in the last decade, from ~55,000 in 2000, to over 109,000 tourists in 2011 (PVA, 2012).

The RISL is the foundation of Palau's tourism industry, with the majority of tourists coming to visit the area, primarily for marine based activities such as diving, snorkeling and kayaking. The RISL is known as a one of the world's top class destinations for divers, and the majority of dive sites in Palau are within the RISL. In 2011, a total of 102,201 permits to visit the RISL were sold to tourists, compared to the total of 109,057 tourists visiting Palau that year. This shows that the vast majority of tourists are visiting the RISL. The 2004 Palau tourism valuation survey showed that over 86% of interviewed tourists had visited the RISL (Office of Planning and Statistics, 2004). According to the 2008 Tourist Action Plan for Palau, 57% of tourists to Palau visit Jellyfish Lake in the RISL, with hundreds of visitors per day (TACP and Clark, 2008). The sale of Rock Island and Jellyfish Lake Permits alone generated over \$3.4 million in 2011.





80

Although the majority of tourism in the RISL is currently focused on the natural marine environment, there is great opportunity to develop other tourist markets, particularly cultural and historical tours. The designation and future marketing of the RISL as a World Heritage Site is also expected to generate further world interest in the area and an expansion of tourism.

The RISL is also an important area for recreational use by the local community, particularly since many families now own boats. As the majority of people live in Koror, the surrounding RISL is therefore the most directly accessible area for boat trips to fish and visit the beaches. The recreational value to people also ties in with the cultural values of the area, with people able to use the area as they have done for centuries. There are numerous local only sites within the RISL, which is important so that tourism does not detract from local enjoyment and use of the area.



# Acknowledgements

We would like to acknowledge and thank the following people for their roles in preparing the plan.

- The traditional owners of the Rock Islands Southern Lagoon the Traditional Leadership of Koror for always taking responsibility for the area, and for having the insight to initiate the planning process and the previous Management Plan.
- Governor Yositaka Adachi, for his ongoing support.
- The Executive Committee appointed to oversee the development of this plan, for their sustained input and effort in the planning process and development of this plan.
- To the staff of the Palau Conservation Society, for their continued effort as part of the core planning team, including the writing of this Management Plan.
- ✤ To the staff of The Nature Conservancy for their vital assistance in the CAP process and the review of the previous Management Plan, particularly Steven Victor, Umiich Sengebau and Andrew Smith.
- Our local partners, especially PICRC, BMR, CRRF, BAC, BTA and EQPB, who provided valuable input, and took the time to meet and refine the Management Plan.
- Koror State Department of Conservations and Law Enforcement staff Chen Po Hao, for the creation of maps included in the document, and Princess Blailes, for administrative assistance throughout the completion of this plan.
- The many people from the community, including the tourism industry, who have helped inform this Management Plan.
- To ICOMOS and IUCN whose recommendations helped refine the objectives and activities of this plan.
- Partners and members of the community who contributed the photographs used in this document.

The Management Plan was completed by the Koror State Department of Conservation and Law Enforcement, with assistance from the Palau Conservation Society and The Nature Conservancy.

The planning team and principal writers of the plan included:

**Ilebrang Olkeriil**, Coastal Management Officer, Koror State Department of Conservation and Law Enforcement.

King Sam, Rock Islands Development/ PR officer, Koror State Department of Conservation and Law Enforcement.

Umai Basilius, Director of Policy and Planning, Palau Conservation Society.

Tiffany Harrison, Palau Conservation Society/ Koror State Department of Conservation and Law Enforcement.



# References

Birkeland, C. and H. Manner. 1989. Resource survey of Ngerukewid Islands Wildlife Preserve: A report to the Government of Palau. The South Pacific Regional Environment Program, World Wildlife Fund, and the International Union for Conservation of Nature. South Pacific Commission, Noumea, New Caledonia.

Carlson, B.A., J.E. Randall and M.N Dawson. 2008. A new species of *Epibulus* (Perciformes: Labridae) from the west Pacific. Copeia 2008(2):476-483.

Clark, G. 2005. A 3000-year culture sequence from Palau, western Micronesia. Asian Perspectives 44(2):349-380.

Colin, P.L. 2009. Marine Environments of Palau. Indo-Pacific Press, San Diego.

Corwin, G., C.L. Rogers, and P.O. Elmquist. 1956. Military Geology of Palau Islands, Caroline Islands. Headquarters U.S. Army Forces Far East, Intelligence Division, Office of the Engineer, Honolulu, Hawaii.

Costion, C., A. Kitalong and T. Holm. 2009 Plant endemism, rarity, and threat in Palau, Micronesia: A geographical checklist and preliminary red list assessment. *Micronesica* 41(1):131-164.

Crombie, R.I. and G.K. Pregill. 1999. A checklist of the herpetofauna of the Palau Islands (Republic of Belau), Oceania. *Herpetological Monographs* 13:29-80.

Engbring, J. 1992. Summary of a 1991 survey of the forest birds of the Republic of Palau. U.S. Fish and Wildlife Service, Honolulu, Hawaii.

Fabricius, K.E., P. Alderslade, G.C. Williams, P.L. Colin, and Y. Golbuu. 2007. Octocorallia in Palau, Micronesia: Effects of biogeography and coastal influences on local and regional biodiversity. In: H. Kayanne, M. Omuri, K.E. Fabricius. E. Verheij, P.L. Colin, Y. Golbuu, and H. Yukihira (eds.), *Coral Reefs of Palau*, pp. 79-89. Palau International Coral Reef Center, Koror, Palau.

Golbuu, Y. 2000. The status of coral reefs in Palau. In: C. Wilkinson (ed.), A Global Coral Reef Monitoring Network Report. Australian Institute of Marine Science.

Hodgkin, E.P. 1970. Geomorphology and biological erosion of limestone coasts in Malaysia. Geological Society of Malaysia Bulletin 3:27-51.

Holm, T.T., E. Matthews, A. Isechal, and A. Gupta. 2008. Important bird areas in Palau: Protecting Palau's natural heritage. Palau Conservation Society, Koror, Palau.

Kitalong Hillmann, A., R.A. Demeo, and T. Holm. 2008. Native Trees and Shrubs of Palau. The Environment, Inc., Koror, Palau.

Maragos, J.E., C. Birkeland, C. Cook, K. Des Rockers, R. Di Rosa, T.J. Donaldson, S.H. Germans, M. Guilbeaux, H. Hirsh, L. Honigman, N. Idechong, P.S. Lobel, E. Matthews, K.J.

McDermid, K.Z. Meier, R. Myers, D. Otobed, R.H. Richmond, B. Smith, and R. Smith. 1994. Marine and coastal areas survey of the main Palau islands: Part 2. *Rapid Ecological Assessment Synthesis Report*. Ministry of Resources and Development, Koror, Palau.

Masse, W.B., J. Liston, J. Carucci, and J.S. Athens. 2006. Evaluating the effects of climate change on environment, resource depletion, and culture in the Palau Islands between AD 1200 and 1600. *Quaternary International* 151:106-32.

Messel, H. and F.W. King. 1991. Survey of the crocodile populations of the Republic of Palau, Caroline Islands, Pacific Ocean. Report prepared for the Government of Palau.

Meyers, R., F.1999. Micronesia Reef Fishes A Field Guide for Divers and Aquarists. Coral Graphics, Guam, U.S.A.

Monniot, F. and C. Monniot. 1996. New collections of ascidians from the western Pacific and southeastern Asia. *Micronesica* 9(2): 133-279.



Monniot, F. and C. Monniot. 2001. Ascidians from the tropical western Pacific. Zoosystema 23(2):201-383.

Nash, R., Eberdong, J. and Solang, S. 2009. Status of the Saltwater Crocodile, *Crocodylus porosus*, in Palau, Micronesia. Vulnerable Marine Species Conservation Program, Bureau of Marine Resources, Ministry of Resources and Development, Republic of Palau.

Nero, K.L. 1987. A cherechar a lokelii: Beads of history of Koror, Palau, 1783-1983. Unpublished PhD thesis. Department of Anthropology, University of California, Berkley.

Nishiwaki, M. and H. Marsh. 1985. The dugong. In: S.H. Ridgeway and R.J. Harrison (eds.), *Handbook of Marine Mammals*, Volume 3, pp. 1-31. Academic Press, London, England.

Office of Planning and Statistics, Bureau of Budget and Planning, Ministry of Finance, Koror, Republic of Palau. 2004. Palau tourism economic valuation survey 2004. Accessed 1<sup>st</sup> of May, 2012 <<u>www.palaugov.net/stats/PalauStats/Publication/palautouriam rpt.pdf</u>>.

Ohba, H., S. Victor, Y. Golbuu, and H. Yukihira. 2007. *Tropical Marine Plants of Palau*. Palau International Coral Reef Center, Koror, Palau.

Osborne, D. 1966. The archaeology of the Palau Islands: An intensive survey. *Bishop Museum Bulletin* No. 230. Bishop Museum Press. Honolulu, Hawaii.

Palau Visitors Authority (PVA). 2012. Visitor Arrival Statistics Publications. Accessed 30 April 2012 <<u>http://www.visit-palau.com/publication/index.cfm?CFID=784794&CFTOKEN=88386682</u>>.

Pratt, H.D. and M.T. Etpison. 2008. Birds and Bats of Palau. Mutual Publishing L.L.C, Honolulu, Hawaii.

Rundell, R.J. 2005. The Land Snails of Belau: Survey of the 16 States. University of Chicago, Chicago, Illinois.

Russello, M., P. Brazaitis, G. Watkins-Colwell, and G. Caccone. 2006. A molecular assessment of the genetic integrity, distinctiveness and phylogeopgraphic context of the saltwater crocodile (*Crocodylus porosus*) on Palau. Special Report to the U.S. Fish and Wildlife Services and the Republic of Palau.

Tourism Action Plan Committee (TAPC) and Clark, L. Tourism Action Plan. Accessed 1<sup>st</sup> May, 2012 <<u>www2.adb.org/Documents/Reports/.../40595-18-PAL-TACR.pdf</u>>.

VanderWerf, E.A. 2007. 2005 bird surveys in the Republic of Palau. US Fish and Wildlife, Honolulu, Hawaii.

Victor, S., Y. Golbuu, H. Yukihira, and R. van Woesik. 2009. Acropora-sized frequencies reflect spatially variable conditions on coral reefs in Palau. *Bulletin of Marine Science* 85(2):149-157.

Yukihira, H., K. Shimoike, Y. Golbuu, T. Kimura, S. Victor, and H. Ohba. 2007. Coral reef communities and other marine biotopes in Palau. In: H. Kayanne, M. Omori, K.E. Fabricius, E. Verheij, P.L. Colin, Y. Golbuu, and Y. Yukihira (eds.), *Coral Reefs of Palau*, pp. 10-29. Palau International Coral Reef Center, Koror, Palau.